

# FEDERAL REGISTER

Vol. 80 Wednesday,

No. 82 April 29, 2015

# Part II

# Department of Transportation

Federal Motor Carrier Safety Administration

National Hazardous Materials Route Registry; Notice

#### **DEPARTMENT OF TRANSPORTATION**

#### Federal Motor Carrier Safety Administration

[Docket No. FMCSA-2014-0022]

#### National Hazardous Materials Route Registry

**AGENCY:** Federal Motor Carrier Safety Administration (FMCSA), Department of Transportation (DOT).

**ACTION:** Notice; current listing of designated and restricted routes for hazardous materials

**SUMMARY:** This notice provides the current National Hazardous Materials Route Registry (NHMRR), which is a listing, as reported by State and Tribal Government routing officials, of all designated and restricted road and highway routes for transportation of highway route controlled quantities (HRCQ) of Class 7 (radioactive) materials (RAM) (HRCQ/RAM) and nonradioactive hazardous materials (NRHMs) transportation. The listing in this notice supersedes the NHMRR published on July 14, 2014, and includes current route limitations and allowances, and information on State and Tribal Government routing agency contacts reported to FMCSA as of March 30, 2015. The notice also responds to comments received on the Agency's Notice and request for comment on this subject published on July 14, 2014. DATES: Effective Date: April 29, 2015.

FOR FURTHER INFORMATION CONTACT: Ms.

Roxane Oliver, (202) 366–0735, or Roxane.Oliver@dot.gov, Hazardous Materials Division, Office of Enforcement and Compliance, Federal Motor Carrier Safety Administration, 1200 New Jersey Ave. SE., Washington, DC 20590. Office hours are from 9 a.m. to 5 p.m., E.T., Monday through Friday, except for Federal holidays.

#### SUPPLEMENTARY INFORMATION:

#### **Table of Contents**

- I. Electronic Access to the National Hazardous Materials Route Registry II. Legal Basis for This Action
- III. Background and Response to Comments IV. About the Tables in the National
- Hazardous Materials Route Registry V. Route Ordering Approach
- VI. National Hazardous Materials Route Registry

# I. Electronic Access to the National Hazardous Materials Route Registry

To find the most up-to-date listing of hazmat routes, you may access the NHMRR directly at: http://www.fmcsa.dot.gov/regulations/hazardous-materials/national-hazardous-materials-route-registry. This

site is the source of information in this notice and displays Hazardous Materials (HM) route listings that reflect any changes made after the publication date of this notice.

#### II. Legal Basis for This Action

Section 5112 of 49 U.S.C. paragraphs (a)(2) and (b) permit States and Tribal Governments to designate and limit highway routes over which HM may be transported provided the State or Tribal Government complies with standards prescribed by the Secretary of Transportation (the Secretary) and meets publication requirements in section 5112(c). To establish standards under paragraph (b), the Secretary must consult with the States, and, under section 5112(c), coordinate with the States to publish periodically a list of currently effective HM highway routing designations and restrictions. Subpart C of 49 CFR part 397 sets out the procedural requirements States and Tribal Governments must follow to establish, maintain, or enforce routing designations for the transport of placardable quantities of NRHM. In Subpart D, § 397.103 sets out the requirements for designating preferred routes for HRCQ/RAM shipments as an alternative to, or in addition to Interstate System highways. For HRCQ/RAM shipments, a preferred route is defined as an Interstate Highway for which no alternative route is designated by the State; a route specifically designated by the State; or both. See § 397.103(b). For the definition of NHRM routes, see § 397.65 "routing designations."

Under a delegation from the Secretary, FMCSA has authority to implement 49 U.S.C. 5112 and 5125(c). Currently, 49 CFR 397.73 establishes public information and reporting requirements for NRHM,2 by States or Tribal Governments who are required to furnish information regarding any new or changed routes to FMCSA within 60 days after establishment. Under 49 CFR 397.103, a State routing designation for HRCQ/RAM routes (preferred routes) as an alternative to, or in addition to an Interstate System highway is effective when the authorized routing agency provides FMCSA with written notification, FMCSA acknowledges receipt in writing, and the route is published in FMCSA's National Hazardous Material Route Registry. FMCSA's regulations in 49 CFR part 397 also include other standards and

procedures that States and Tribal Governments must follow to establish, maintain, and enforce designations specifying road and highway routes within their jurisdictions over which HRCQ/RAM and NRHM may or may not be transported, and to impose limitations or requirements for transporting these materials over applicable roads and highways. The Office of Management and Budget (OMB) has approved these collections of information under control number 2126–0014, Transportation of Hazardous Materials, Highway Routing.

# III. Background and Response to Comments

In 49 CFR part 172, the Pipeline and Hazardous Materials Safety Administration (PHMSA) publishes a list of proper shipping names with corresponding identification numbers for HM that must be used when offering for transportation, or transporting any chemical or product that is a HM, hazardous substance or hazardous waste, as defined in 49 CFR 171.8. PHMSA lists HM in nine Classes, based on the type of substance and hazard, and determines the quantities that require a placard on the vehicle (e.g., truck, railroad car) transporting the substance so that emergency responders can identify the hazard at a distance.

State and Tribal Governments may designate routes for transporting these HM. The States and Tribal Governments may also establish limitations for the use of routes under section 5112 by using the required procedures specified in 49 CFR part 397. Carriers must develop written route plans for transporting HRCQ/RAM, and adhere to the written route plan [§§ 397.71 and 397.101(d)].

The NHMRR provides publicly accessible information concerning designated routes, which are mandatory assigned routes for transporting HM shipments and restricted routes over which such shipments may not be transported. FMCSA last published the NHMRR on July 14, 2014 (79 FR 40844). That listing reflected the Agency's validation through publicly available information of route designations and limitations, using as the starting point a 2008 spreadsheet developed to address requirements of the Implementing Recommendations of the 9/11 Commission Act of 2007. While validating HM route entries, FMCSA identified other information that could either enhance the NHMRR or correct identified issues. (For detailed information, see the July 2014 Federal Register document.) The July 2014 notice also sought comment on a new

<sup>149</sup> CFR 1.87(d)(2).

<sup>&</sup>lt;sup>2</sup> 49 CFR 397.65 defines NRHM as, "A nonradioactive hazardous material transported by motor vehicle in types and quantities which require placarding, pursuant to Table 1 or 2 of 49 CFR 172.504."

approach to ordering the routes and presenting the listings table.

#### Response to Comments

The Agency received five comments on the notice. Two industry organizations the American Trucking Associations (ATA) and the Institute of Makers of Explosives (IME) endorsed the new route order approach and content listing. ATA commended FMCSA for updating the routes with a "user-friendly planning tool." However, ATA encouraged FMCSA to update the NHMRR process to implement the requirements of section 33013 of the Moving Forward for Progress in the 21st Century Act of 2012 (MAP-21) concerning establishing the form, manner, and timetable for State and Tribal Governments to issue and update HM route information. ATA asserted that until FMCSA updates the route registry process, States could not change HM routes and carrier operations could be affected adversely by conflicts between State and Federal officials over which routes to enforce.

IME expressed support for FMCSA's revised "streamlined approach," stating that the new ordering approach was easy to understand and access. IME asserted, however, that the Agency either should use "preemptive authority" to compel State and Tribal Governments to update incorrect HM route information, or remove the designations from the NHMRR. Two State Government commenters (Texas and Commonwealth of Virginia Department of Transportation) and one individual citizen offered corrections to contact information, street names, or jurisdictional boundaries.

Regarding ATA's comments on updating the NHMRR process to conform to MAP–21, FMCSA published a Technical Amendments Rule that included provisions to address section 33013 of the statute. [79 FR 59450; October 2, 2014]. Among the amendments was a State reporting requirement to include the name of the agency responsible for HM highway route designations, and another to clarify that any State or Tribalgovernment-designated route is effective only after publication in the NHMRR. The NHMRR process now conforms to MAP–21.

FMCSA notes that in response to IME's comment on preemption, the Agency does not have preemptive authority to update State routing information. The Agency will continue notifying States concerning their obligations to submit correct and updated HM routing information. However, the applicable statute requires

the Agency to update HM route listings in coordination with the States' submissions. A citizen who believes there are errors in these listings, such as the individual who commented on this notice, should contact the State entity responsible for designating and maintaining that State's listings.

The Agency has corrected the listing based on comments received from the State agencies with responsibility for HM route designations. The technical amendments referenced above should result in the maintenance of a current list of State and Tribal agencies and contacts that can provide current information on HM routes. Going forward, these entities can promote carrier and driver compliance by using the new ordering approach to provide clear route descriptions for each HM route. Specifically, State and Tribal entities should consider clearly defining each route, including start and endpoints (e.g., road intersections, mile marker numbers, geographic features, and boundary delineations). An example of clear start and endpoints might be for this Delaware route, "Interstate 495 from Interstate 95 [southwest of Wilmington, Delaware] to Interstate 95 [northeast of Wilmington, Delaware]." Entities also should consider providing county and city information for each route, which information is especially important for HM routes that cross jurisdictional boundaries (e.g., "North Prince of Wales Rd. from Big Salt Lake Rd. [Thorne Bay] north to the Labouchere Bay [Prince of Wales]" [AK]). Finally, HM route descriptions should include commonly used names for each road to avoid including duplicate descriptions in the NHMRR of the same route (e.g., "Loop 375/Americas Ave [El Paso] from Border Highway/Loop 375 to Interstate 10" [TX]).

# IV. About the Tables in the National Hazardous Materials Route Registry

As stated above, the only comments FMCSA received on the new route ordering approach and table expressed support for these changes, and the NHMRR published today reflects the same route ordering approach and content presentation as the listing published July 14, 2014. Today's listing also includes additions, changes, and corrections received from four State authorities (Colorado, Ohio, Texas, and Virginia). Any remaining Quality Assurance (QA) issues are noted in the "FMCSA QA Comment" column in the NHMMR tables for the applicable jurisdictions.

Note that the following 14 States have no designated or restricted HM routes in

the NHMRR: Connecticut, Hawaii. Kansas, Maine, Mississippi, Missouri, Nevada, New Hampshire, New Jersey, North Carolina, North Dakota, South Carolina, Vermont, and Wisconsin. Note, too, that the NHMRR does not include HM route designations and restrictions applicable to lands under the jurisdiction of Federal entities except for National Park Service (NPS) lands in Montana and South Dakota. The listing of HM routes on NPS lands is based on information readily available to FMCSA at the time of publication of this notice and may not be complete.

NPS regulations generally prohibit commercial motor vehicles and traffic in National Parks, including commercial shipments of HM (36 CFR 5.6). However, a park Superintendent may allow commercial motor vehicles in a National Park subject to permits issued by the Superintendent, and according to terms and conditions set in those permits. In the case of an HM shipment, if the Superintendent designates a route for HM shipments, the operator of the motor vehicle must apply for the permit under 36 CFR 1.6. The Superintendent will apply criteria in that provision to make a determination whether such a shipment is permissible, identify routes, and set other terms and conditions. Subject to obtaining the proper permit, current NPS regulations provide conditions for HM shipments along specified routes in Yellowstone (36 CFR 7.13) and Badlands (36 CFR 7.23) National Parks. NPS regulations expressly state the operator's obligation to comply with any State or Federal laws and regulations applicable to transportation of HM, including 49 CFR subtitle B (i.e., parts 100 to 1699). HM motor carriers and drivers should consult the Federal authorities with jurisdiction over Federal lands and activities on those lands for route information.

The NHMRR presents HM route information in up to three tables per State. The three table possibilities are: (1) "Restricted Routes" (prohibited routes for specified classes of HM shipments), (2) "Designated HRCQ/ RAM Routes" (permissible routes tor transporting HRCQ quantities of Class 7 [radioactive] HM shipments), and (3) "Designated NRHM Routes" (permissible routes for transporting specified classes of non-radioactive HM shipments). To help users and stakeholders interested in HM transportation operations understand the route ordering approach and table presentation, FMCSA is repeating the description of the NHMRR elements in

today's notice that was provided in the July 14, 2014, notice.

#### V. Route Ordering Approach

Each listing in the NHMRR includes codes to identify each route designation and each route restriction reported by the State. Designation codes identify the routes along which a driver can or must transport specified HM. Among the designation codes is one for "preferred routes," which is defined in § 397.101(b)(1) <sup>3</sup> and applies to transporting "a highway route

controlled quantity of Class 7 (radioactive) materials." Restriction codes identify the routes along which a driver cannot transport specified HM shipments. Table 1 presents information on each restriction and designation code.

TABLE 1—RESTRICTION/DESIGNATION KEY

Restrictions	Designations
0—ALL Hazardous Materials	A—ALL NRHM Hazardous Materials. B—Class 1—Explosives. I—Poisonous Inhalation Hazard (PIH). P—*Preferred Route* Class 7—Radioactive.

Each HM table is sorted by the "Route Order" column to help drivers navigate designated NRHM and HRCQ/RAM routes more easily and avoid restricted routes. At a minimum, each entry in the "Route Order" column, includes a capital letter and may contain a combination of capital letters, Arabic numbers, dashes, and decimals that present a "route order character" identifying the ordering relationship of each HM route in the table. The following table presents the alphanumeric key for understanding route order characters.

TABLE 2—ROUTE ORDER CHARACTER
NAMING APPROACH

Order level	Alphanumeric identifier	Route order character example
1	A, B, C Z, AA, AB.	A
2	1, 2, 3 A, B, C	A1 A2A

Table 2—Route Order Character Naming Approach—Continued

Order level	Alphanumeric identifier	Route order character example
4 5 6 7 8 9	1.0, 2.0, 3.0 A, B, C	A3A-1.0 A4A-1.0-A A5A-1.0-A1 A6A-1.0-A1A A7A-1.0-A1A- 1.0 A8A-1.0-A1A- 1.0-A A9A-1.0-A1A- 1.0-A1

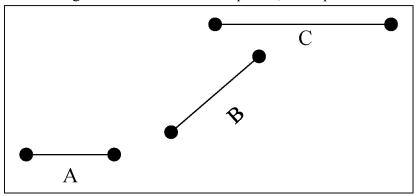
For the majority of states, the route order characters generally progress no further than the fourth order level. Alaska, California, Colorado, Illinois, Louisiana, Rhode Island, and Texas have route order characters beyond level four.

The route ordering approach is based on how distinct HM routes connect

(each HM route is a separate row in the HM table). An HM route is a single road segment that does not connect (i.e., does not share a terminus) with any other HM route. In this instance, the route order character will be a capital letter only. The route order character for HM routes begins at the first order level with a capital letter identifier (A, B, C, etc.) for each distinct HM route. If there are more than 26 distinct HM routes in a State (as with California and Texas), the first order level for the 27th HM route will begin with two capital letters and continue in alphabetical sequence for each new HM route (AA, AB, AC, etc.).

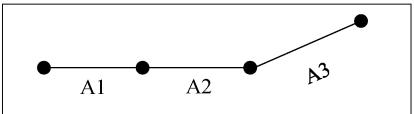
For each HM table for a State, the route order character lettering runs directionally from Southwest to Northeast. For example, if the first letter of a route order character is "A," the route is the first HM route encountered beginning from the Southwest section and moving across the State. Figure 1 displays an example of this relationship.

Figure 1. – Route Order Sequence, Example A



A "continuous route" is a sequence of distinct HM routes that connect at the termini. The individual HM routes will have the same first order level capital letter, with a second order level number added for each new, connecting HM route. In a continuous route, the second order level number increases by one from west to east for each connecting HM route (e.g., A1, A2, A3). Figure 2 displays an example of this relationship.

Figure 2. – Route Order Sequence, Example B

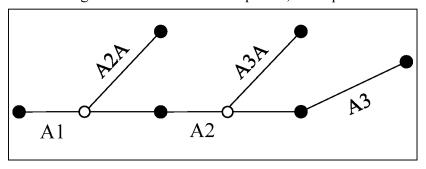


A "continuous route with junctions" is a sequence of distinct HM routes that connect and intersect or branch. A junction may either be an intersection where two HM routes cross; or a branch where a new HM route starts at the termini of the previous HM route or at a point along the HM route (see A2A or

A3A in Figure 3). For a continuous route with junctions, the route order character begins alphabetically with a first order level capital letter, a second order level number, and at each junction, a third order level alphabetical letter. When an HM route (e.g., A1, A2) junctions, each new HM route will have

a capital letter as the third element in the route order character and the second order level numeric character increases by one. In Figure 3, A1, A2, and A3 are continuous HM routes (*i.e.*, connect at the termini) and A2A and A3A junction with HM routes A1 and A2 respectively.

Figure 3. – Route Order Sequence, Example C



If an HM route (e.g., A2A, A2B) junctions a second time, the sequence will include the fourth order level

which begins with a hyphen and number followed by a decimal point and a zero; the second order level number increases by one. In Figure 4, the next junction from A2A is A3A–1.0.

A3A-1.0

A1

A2

Figure 4. – Route Order Sequence, Example D

If a road segment (e.g., A3A–1.0) junctions a third time the fifth order level begins with a hyphen and an

alphabetical letter; the second order level number increases by one. In Figure

5, the next junction from HM route A3A-1.0 is A4A-1.0-A.

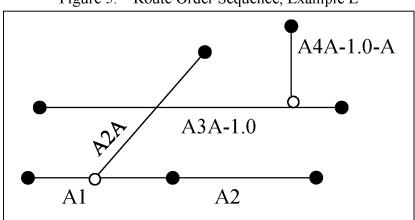


Figure 5. – Route Order Sequence, Example E

The pattern of increasing and alternating sequential numbers, letters, dashes, and decimals continues for each new junction from a road segment. For the three HM tables (Designated NRHM Routes, Designated HRCQ/RAM Routes, and Restricted HM Routes), the route ordering sequence begins anew, with the first HM route originating in the Southwest starting with the letter A.

Figures 6, 7 and 8 illustrate the ordering approach for a subset of Designated NRHM Routes in Lorain, Ohio, Columbus, Ohio, and Denver, Colorado. High-resolution images of Figures 6, 7, and 8 also will be available for review in the docket.

The regulatory process that States must follow for route designations and limitations is provided in 49 CFR part 397. FMCSA continues to seek comment from the States of Alaska and California, and the District of Columbia about the route quality assurance issues identified in the tables as "FMCSA QA Comment."

Issued on: April 21, 2015.

T.F. Scott Darling, III, Chief Counsel.

BILLING CODE 4910-EX-P

C2A C2C Lorain C3B-1.0 C4B-1.0 C5B-1.0 (3) Amherst South Amberst HM DESIGNATED ROUTE UNDESIGNATED ROUTE 1.5 Miles Road network data sources: "U.S. and Canada Detailed Streets," ESRI, 2005, Published 06.30.2010; Redlands, CA; "U.S. Major Highways" and "U.S. Highways," Census 2000-2002TIGER Line files, ESRI, 2000-2002; Redlands, CA.

Figure 6. - Select Designated NRHM Routes in Lorain, Ohio [See Table 85]

W Westerville Dublin A2D Huber Ridg A2D Rivertea Minerva Park Hilbard Gahanna Upper Arlington Columbus Grandviev Heights A2A Valleyvi Bexley Whitehall Lincoln Village New Rome 🖁 A2C Brice Blacklick Estates Urbanciest Grave City Groveport HM DESIGNATED ROUTE UNDESIGNATED ROUTE

Figure 7. – Select Designated NRHM Routes in Columbus, Ohio [See Table 85]

Road network data sources: "U.S. and Canada Detailed Streets," ESRI, 2005, Published 06.30.2010: Redlands, CA, "U.S. Major Highways" and "U.S. Highways," Census 2000-2002TIGER Line files, ESRI, 2000-2002: Redlands, CA.

**Denver Area** Longmont 123 A2I Fort Collins A4E-1.0 A5E-1.0 Denver A5G A2E Œ []A5E-1.0 Ø  $\mathbb{N}$ olorado Springs A2C Pueblo 8 A3A-3.0 [:] $\mathbb{Z}_{2}$ HM DESIGNATED ROUTE UNDESIGNATED ROUTE 60 Miles

Figure 8. – Select Designated NRHM Routes in Colorado [See Table 22]

Road network data sources: "U.S. and Canada Detailed Streets," ESRI, 2005, Published 06.30.2010; Redlands, CA; "U.S. Major Highways" and "U.S. Highways," Census 2000-2002TIGER Line files, ESRI, 2000-2002 Redlands, CA.

## VI. National Hazardous Materials Route Registry

# TABLE 3. – State: Alabama

State Agency: POC: Address:	AL DOT Randy Braden 1409 Coliseum Blvd. Montgomery, AL 36130	FMCSA: FMCSA POC: Address:	AL FMCSA Field Office AL Motor Carrier Division Administrator 520 Cotton Gin Rd. Montgomery, AL 36117
Phone: Fax: Web Address:	(334) 242-6474 (334) 242-6378 www.dot.state.al.us	Phone: Fax:	(334) 209-4954 (334) 290-4944

### Table 4. - Alabama - Restricted HM routes

Desig- nation Date	Route Order	Route Description	City	County	Restriction(s) (0,1,2,3,4,5,6,7,8, 9,i)
11/07/94	1/07/94 A Wallace Twin Tunnels [I-10 & US 90 in Mobile]  [A signed detour is in place to direct traffic along Water St., US 43, and Alt US 90. Traffic will pass over the Mobile River using the Cochrane Bridge.]		Mobile		0

## TABLE 5. - Alabama - Designated HRCQ/RAM routes

Desig- nation Date	Route Order	Route Description	City	County	Designation(s) (A,B,I,P)
08/26/96	A1	Interstate 10 from Mobile City Limits to Exit 26B [Water St] [Eastbound Traffic: To avoid the downtown area, exit on I-65 North]	Mobile		P
08/26/96	A2A	Interstate 65 from Interstate 10 to Interstate 165 [A route for trucks wishing to by-pass the downtown area.]	Mobile		P
08/26/96	A2B	Water St. [Mobile] from Interstate 10 [exit 26B] to Interstate 165	Mobile		P

TABLE 5 - Alahama -	- Designated HRCQ/RAM routes
TABLE J Alabama -	Designated The Oriental Toutes

	TABLE 5. – Atabama – Designated HKCQ/KAMI fourtes						
Desig- nation Date	Route Order	Route Description City County		Designation(s) (A,B,I,P)			
08/26/96	A3A	Interstate 65 from Mobile City Limits to Interstate 165	Mobile		P		
08/26/96	A3B	Interstate 165 from Water St. [Mobile] to Bay Bridge Rd. exit [Mobile]	• • •		P		
08/26/96	A4B	Bay Bridge Rd. [Mobile] from Interstate 165 to Battleship Parkway [over Africa Town Cochran Bridge] [Westbound Traffic: Head south on I-165; To by- pass the downtown area, head north on I-165.]	ship Parkway [over Africa Town Cochran e] bound Traffic: Head south on I-165; To by-		P		
08/26/96	A5B	Battleship Parkway [Mobile] from Bay Bridge Rd. [Mobile] to Interstate 10 [exit 27]	Mobile		P		
08/26/96	A6B	Interstate 10 from Mobile City Limits to Exit 27	Mobile		P		
09/27/93	В	Interstate 459 from Interstate 20/I-59 [Northeast of Birmingham] to Interstate 20/I-59 [Southwest of Birmingham] [This route should be used in licu of I-20/I-50 in the Birmingham area, Jefferson county.]	Birmingham	Jefferson	P		

TABLE 6. – Alabama – Designated NRHM routes

Desig- nation Date	Route Order	Route Description	City	County	Designation(s) (A,B,I,P)
11/07/94	A	US 43/Alt US 90 from State 16/US 90 or I-10 to State 16/US 90 or I-10 [Alternate route for Wallace Twin Tunnels, Mobile County.]	Mobile	A	

### TABLE 7. – State: Alaska

**State Agency:** AK DOT FMCSA: AK FMCSA Field Office POC: Sgt. Daniel Byrd **FMCSA POC:** AK Motor Carrier Division Administrator Address: Transportation & Public Facilities Frontier Building, Address: 12050 Industry Way Suite 260 3601 "C" Street #0-6 MS-2540 Anchorage, AK 99515 Anchorage, AK 99503 (907) 271-4068 Phone: (907) 365-1207 Phone: Fax: (907) 586-8365 Fax: (907) 271-4069 Web Address: www.dot.state.ak.us

TABLE 8. – Alaska – Designated NRHM routes

Desig- nation Date		Route Order	Route Description	City	Designation(s) (A,B,I,P)	FMCSA QA Comment
11/01/05	Al		Pasagshak Rd. from Chiniak Highway south to end of road	Kodiak	A	
11/01/05	A2		Chiniak Highway from West Rezanof Dr. to Pasagshak Rd.	Kodiak	A	
11/01/05	A3		West Rezanof Dr. from Marine Way to Chiniak Highway	Kodiak	A	
11/01/05	A4		Marine Way from ocean to West Rezanof Dr.	Kodiak	A	
11/01/05	A4A		Airport Terminal Rd. from Rezanof Dr. south to end of road	Kodiak	A	
11/01/05	B1		Kachemak Bay Dr. from Sterling Highway/Homer Spit Rd. to East End Rd.	Homer	A	
11/01/05	B2		Sterling Highway from Seward Highway to Homer Spit Rd.	Moose Pass and Homer	A	
11/01/05	ВЗА		K-Beach Rd. from Bridge Access Rd. to Sterling Highway	Kenai	A	
11/01/05	ВЗВ		Seward Highway from Gambell/Ingra split to Railway Ave.	Anchorage and Seward	A	
11/01/05	B4A		Bridge Access Rd. from Kenai Spur Highway to K-Beach Rd."	Kenai	A	

	TABLE 8. – Alaska – Designated NRHM routes					
Desig- nation Date	Route Order	Route Description	City	Designation(s) (A,B,I,P)	FMCSA QA Comment	
11/01/05	B4B	Gambell St. from Third Ave. to Seward Highway	Anchorage	A		
11/01/05	B4B	Ingra St. from Third Ave. to Seward Highway	Anchorage	A		
11/01/05	B4B-1.0	Nash Rd. from Seward Highway to Morris Ave.	Seward	A		
11/01/05	B4B-2.0	O'Malley Rd. from Minnesota Dr. to Seward Highway	Anchorage	A		
11/01/05	B5A-1.0	Kenai Spur Highway from Beach Bay Rd. along coast to Marathon Rd.	Kenai	A		
11/01/05	B5B-2.0	Minnesota Drive from Tudor Rd. to O'Malley Rd.	Anchorage	A		
11/01/05	B5B-3.0	Third Ave. from the ocean to Reeve Blvd.	Anchorage	A		
11/01/05	B6A-1.0-A	Nikishka Beach Rd. from Dock Gate Rd. to Kenai Spur Highway	Kenai	A		
11/01/05	B6B-2.0	Tudor Road from Muldoon Rd. to Minnesota Drive	Anchorage	A		
11/01/05	B6B-2.0-A	Raspberry Road from the ocean to Minnesota Drive	Anchorage	A		
11/01/05	B6B-3.0-A	Reeve Blvd. from Post Rd. to 5th Ave.	Anchorage	A		
11/01/05	B7B-2.0	Muldoon Road from Glenn Highway to Tudor Rd.	Anchorage	A		
11/01/05	B7B-3.0-A	Post Rd. from Whitney Rd. to Reeve Blvd.	Anchorage	A		
11/01/05	B8B-2.0-B	Glenn Highway from 5th Ave. to Richardson Highway	Anchorage and Glenallen	A		

		TABLE 8. – Alaska – Designated	NRHM routes		
Desig- nation Date	Route Order	Route Description	City	Designation(s) (A,B,I,P)	FMCSA QA Comment
11/01/05	B8B-3.0-A	Whitney Rd. from Ocean Dock Rd. to Post Rd.	Anchorage	A	
11/01/05	B9B-2.0-B1	Artillery Rd. from Mausel St. to Artillery Rd./Glenn Highway overpass	Eagle River	A	
11/01/05	B9B-2.0-B2	George Parks Highway from Glenn Highway northwest to Richardson Highway	Fairbanks and Wasilla	A	
11/01/05	B9B-2.0-B3	Palmer/Wasilla Highway from Glenn Highway to Knik Goose Bay Rd.	Palmer and Wasilla	A	
11/01/05	B9B-2.0-B4	Palmer-Fishhook Rd. from Glenn Highway north to Willow Fishhook Rd.	Palmer	A	
11/01/05	B9B-3.0-A	Ocean Dock Road from the ocean to Whitney Rd.	Anchorage	A	
11/01/05	B10B-2.0-B2	Richardson Highway from George Parks Highway (Fairbanks) southeast to Meals Ave. (Valdez)	Fairbanks and Valdez	A	
11/01/05	B10B-2.0-B2A	Sheep Creek Rd. from George Parks Highway to Murphy Dome Rd., continuing on Goldstream Rd. to Steese Highway	Fairbanks	A	
11/01/05	B10B-2.0-B2B	Geist Rd. from George Parks Highway to Peger Rd.	Fairbanks	A	
11/01/05	B10B-2.0-B2C	Airport Way from George Parks Highway to Cushman St.	Fairbanks	A	
11/01/05	B10B-2.0-B3	Knik Goose Bay Rd. from Palmer/Wasilla Highway to Point MacKenzie Rd.	Wasilla/ Knik	A	
11/01/05	B11B-2.0-B2B-1.0	Johansen Expressway from Geist Rd. to Steese Expressway/Elliot Highway	Fairbanks	A	

	TABLE 8. – Alaska – Designated NRHM routes					
Desig- nation Date	Route Order	Route Description	City	Designation(s) (A,B,I,P)	FMCSA QA Comment	
11/01/05	B11B-2.0-B2B-2.0	Peger Rd. from Geist Rd. southward until end of road	Fairbanks	A		
11/01/05	B11B-2.0-B2D	Steese Highway from Richardson Highway (Fairbanks) to end of road (Circle)	Fairbanks and Circle	A		
11/01/05	B11B-2.0-B2E	Badger Rd. from Richardson Highway to Richardson Highway	Fairbanks and the North Pole	A		
11/01/05	B11B-2.0-B2F	Old Richardson Highway from Richardson Highway to Laurance Rd.	North Pole	A		
11/01/05	B11B-2.0-B3	Point McKenzie Rd. from Knik Goose Bay Rd. south to end of road	Port MacKenzie	A		
11/01/05	B12B-2.0-B2B-2.0-A	Van Horn Rd. from Cushman St west to University Ave.	Fairbanks	A		
11/01/05	B12B-2.0-B2D-1.0	Elliott Highway from Steese Highway (Fairbanks) to Airfield Access (Manley Hot Springs)	Fairbanks and Manley Hot Springs	A		
11/01/05	B12B-2.0-B2F	Laurance Rd. from Old Richardson Highway east to end of road	North Pole	A		
11/01/05	C1	South Tongass Highway from North Tongass Highway east to end of road	Ketchikan	A		
11/01/05	C2	North Tongass Highway from South Tongass Highway north to end of road	Ketchikan	A		
11/01/05	D1	Hydaburg Highway from Craig/Klawock/Hollis Highway south to ocean	Hydaburg	A		
11/01/05	D2A	Craig/Klawock/Hollis Highway from Big Salt Lake Rd. east to Hollis Ferry Terminal Rd.	Klawock and Hollis	A		

		TABLE 8. – Alaska – Designated	NRHM routes		
Desig- nation Date	Route Order	Route Description	City	Designation(s) (A,B,I,P)	FMCSA QA Comment
11/01/05	D3A-1.0	Big Salt Lake Rd. from Thorne Bay Rd. south to Craig/Klawock/Hollis Highway	Klawock	A	
11/01/05	D3A-2.0	Hollis Ferry Terminal Rd. from Craig/Klawock/Hollis Highway to end of road	Hollis	A	
11/01/05	D4A-1.0-A	North Prince of Wales Rd. from Big Salt Lake Rd. (Thorne Bay) north to the Labouchere Bay (Prince of Wales)		A	
11/01/05	D4A-1.0-B	Thorne Bay Rd. from Big Salt Lake Rd. east to Sandy Beach Rd.	Thorne Bay	A	
11/01/05	EI	Zimovia Highway from Bennett St./Wrangell Avenue south to McCormick Creek Rd	Wrangell	A	
11/01/05	E2	Bennett St. from Airport Rd. to Wrangell Ave.	Wrangell	A	
11/01/05	FI	Mitkof Highway from Nordic Dr. to end of road	Petersburg	A	
11/01/05	F2	Nordic Dr. from ocean to Mitkof Highway	Petersburg	A	
11/01/05	F3A	Haugen Dr. from Sandy Beach Rd. to Nordic Dr.	Petersburg	A	
11/01/05	H1	Halibut Point Rd. along coast to Sawmill Creek Rd.	Sitka	A	
11/01/05	H2	Sawmill Creek Rd. from end of Rd. west to Halibut Point Rd.	Sitka	A	
11/01/05	Н3А	Lake St. from Sawmill Creek Rd. to Harbor Dr.	Sitka	A	
11/01/05	H4A	Harbor Drive from Lake St. to Airport Rd.	Sitka	A	

	TABLE 8. – Alaska – Designated NRHM routes					
Desig- nation Date	Route Order	Route Description	City	Designation(s) (A,B,I,P)	FMCSA QA Comment	
11/01/05	H5A	Airport Rd. from Harbor Dr. to ocean	Sitka	A		
11/01/05	I	Airport Way to and from Garteeni Highway	Hoonah	A		
11/01/05	J	Cannery Rd. from Hoonah Ferry Terminal Rd. to end of road	Hoonah	A		
11/01/05	K	North Douglas Highway along coast to Douglas Highway	Juneau	A		
11/01/05	L1	Thane Rd. from Franklin St. to end of road	Juneau	A		
11/01/05	L2	Egan Dr. from Glacier Highway to Franklin St to Thane Rd.	Juneau	A		
11/01/05	L3	Glacier Highway along coast to Egan Dr.	Juneau	A		
11/01/05	L3A	Channel Dr. from Egan Dr. to Egan Dr.	Juneau	A		
11/01/05	L3B	Yandukin Dr. from Egan Dr. west to Shell Simmons Dr.	Juneau	A		
11/01/05	L4B	Shell Simmons Dr. from Yandukin Dr. to Yandukin Dr.	Juneau	A		
11/01/05	M1	Old Haines Highway/Beach Rd. from Second Ave. east to end of road	Haines	A		
11/01/05	M2A	Haines Highway from the intersection of Main St. to Second Ave.	Haines	A		
11/01/05	M2B	Second Ave. from Union St. to Beach Rd.	Haines	A		
11/01/05	M3A	Haines Highway from Main St. west to US/Canada Border	Haines	A		

TABLE 8. – Alaska – Designated NRHM routes						
Desig- nation Date	Route Order	Route Description	City	Designation(s) (A,B,I,P)	FMCSA QA Comment	
11/01/05	M3A-1.0	Union St. from Haines Highway/Lutak Rd./Second Ave to Haines Highway/Main St.	Haines	A		
11/01/05	M4A-1.0-A	Haines Highway/Lutak Rd. from Ferry Terminal Rd. to Haines Highway/Main St.	Haines	A		
11/01/05	<b>M4A-2</b> .0	Airport Rd. from Haines Highway west to Haines Airport	Haines	A		
11/01/05	M5A-1.0-A	Ferry Terminal Rd. from ocean to Haines Highway/Lutak Rd.	Haines	A		
11/01/05	N	Klondike Highway from State St. to US/Canada Border	Skagway	A		
11/01/05	01	Dangerous River Rd. from ocean to ocean	Yakutat	A		
11/01/05	O2A	Mallott Ave. from Airport Rd. to ocean	Yakutat	A		
11/01/05	O3A	Airport Rd. from Mallott Ave. southeast to airport	Yakutat	A		
11/01/05	TBD	Cushman St. from the Johansen Expressway to Peger Rd.	Fairbanks	A	Unable to confirm route information with state.	
11/01/05	TBD	Illinois Street from the Johansen Expressway to Phillips Field Rd.	Fairbanks and the North Pole	A	Unable to confirm route information with state.	
11/01/05	TBD	Phillips Field Rd. from Geist Rd. to Illinois St.	Fairbanks and the North Pole	A	Phillips Field Rd. is not in the Alaska GIS database of HM routes.	
					Unable to confirm route information with state.	

	TABLE 8. – Alaska – Designated NRHM routes					
Desig- nation Date	Route Order	Route Description	City	Designation(s) (A,B,I,P)	FMCSA QA Comment	
11/01/05	TBD	Airport Rd. from Keku Rd. north	Kake	A	Unable to confirm route information with state.	
11/01/05	TBD	Church Street	Kake	A	Church St. is not in the Alaska GIS database of HM routes.	
					Unable to confirm route information with state.	
11/01/05	TBD	Fourth St. from Church St. to Kake Rd.	Kake	A	Church St. and Fourth St. are not in the Alaska GIS database of HM routes.	
					Unable to confirm route information with state.	
11/01/05	TBD	Kake Rd. from 4th St. to Keku Rd.	Kake	A	Keku Rd. is the only road in the route description included in the Alaska GIS database of HM routes.	
					Unable to confirm route information with state.	
11/01/05	TBD	Keku Rd. from Church St. to Airport Rd.	Kake	A	Church St. is not in the Alaska GIS database of HM routes.	
					Unable to confirm route information with state.	

		TABLE 8. – Alaska – Designat	ted NRHM routes		
Desig- nation Date	Route Order	Route Description	City	Designation(s) (A,B,I,P)	FMCSA QA Comment
11/01/05	TBD	Silver Spike Rd.	Kake	A	Silver Spike Rd. is not in the Alaska GIS database of HM routes.
					Unable to confirm route information with state.
11/01/05	TBD	Douglas Highway along coast	Juneau	A	Two distinct route segments appear to comprise Douglas Highway:
					(1) North Douglas Highway from Douglas Highway roundabout to end of road; and
					(2) Douglas Highway from Egan/Glacier Highway to end of road
					Unable to confirm route information with state.
11/01/05	TBD	Marathon Road from Kenai Spur Rd. north	Kenai	A	Marathon Rd. is not in the Alaska GIS database of HM routes.
					Unable to confirm route information with state.

### TABLE 9. – State: Arizona

State Agency: AZ DOT FMCSA: AZ FMCSA Field Office

POC: Mike Manthey FMCSA POC: AZ Motor Carrier Division Administrator Address: 400 East Van Buren St., Suite 401

Phoenix, AZ 85007 Phoenix, AZ 85004

**Phone:** (602) 712-8888 **Phone:** (602) 379-6851 **Fax:** (602) 407-3243 **Fax:** (602) 379-3627

Web Address: www.azdot.gov

## $T {\sf ABLE~10.} - \underline{Arizona - Restricted~HM~routes}$

Designation Date	Route Order	Route Description	Restriction(s) (0,1,2,3,4,5,6, 7,8,9,i)
03/27/99	A	Exit Ramp from US 60 [Eastbound] to State 101[Southbound]	0
03/20/99	В	Exit Ramp from US 60 [Westbound] to State 101[Northbound]	0
01/01/90	С	Interstate 10 [Deck Tunnel - Phoenix] from 7th St. exit [Mile Post 144.3] to 7th Ave. exit [Mile Post 146.2] [Interstate 17 is the designated truck route which has been posted as the alternative route for hazmat traffic.]	0
10/16/95	D	State 202 from Mile Post 8.33 [McClintock Exit] to Mile Post 11.07 [Dobson Exit] [Alternate Routes are as follows:  1. McClintock to University to Dobson 2. McClintock to McKellips to SR-101 Note: Freeway ends at SR-101 with temporary lanes to Dobson. Alternative routing may vary with continuing construction.]	0

### TABLE 11. – <u>Arizona – Designated NRHM routes</u>

Designation	Route	Route Description	Designation(s)
Date	Order		(A,B,I,P)
01/01/90	A	Interstate 17 from Interstate 10 [west of Deck Tunnel] to Interstate 10 [east of Deck Tunnel]	A

**Phone:** 

### TABLE 12. - State: Arkansas

State Agency: AR Hwy & Transportation Dept. FMCSA: AR FMCSA Field Office

POC: Yolanda Gomillion FMCSA AR Motor Carrier Division Administrator

Address: Arkansas Highway Police Div. POC: Room 2427 Federal Building

10324 Interstate 30 Address: 700 W. Capitol Ave. Little Rock, AR 72209 Little Rock, AR 72201

Little Rock, AR 72209 Little Rock, AR 72 (501) 569-2546 **Phone:** (501) 324-5050

 Fax:
 (501) 569-4998
 Fax:
 (501) 324-6562

 Web Address:
 www.arkansashighways.com

### TABLE 13. – Arkansas – Restricted HM routes

Desig- nation Date	Route Order	Route Description	City	Restriction(s) (0,1,2,3,4,5,6, 7,8,9,i)
07/08/92	Al	Interstate 630 [Entire Highway] [Downtown Little Rock. Exception for local delivery.]	Little Rock	0
07/08/92	A2A	Interstate 30 from Interstate 440 to Interstate 40 [in downtown Little Rock] [Exception for local delivery.]	Little Rock	0

### TABLE 14. – Arkansas – Designated HRCQ/RAM routes

Desig- nation Date	Route Order	Route Description	City	Designation(s) (A,B,I,P)
unknown	Al	Interstate 30 from Interstate 440 to Texas [Memphis to Texarkana Route. Use this route in lieu of I-430, I-630 or that portion of I-30 connecting I-40 and I-440]		P
11/28/88	A2	Interstate 440 from Interstate 40 to Interstate 30 [Memphis to Texarkana route Use this route in lieu of I-430, I-630 or that portion of I-30 connecting I-40 and I-440]		P
11/28/88	A3A	Interstate 40 from Tennessee to Oklahoma [Memphis to Fort Smith route]		P

### TABLE 15. – State: California

State Agency: CA Highway Patrol FMCSA: CA FMCSA Field Office

POC: Tian-Ting Shih FMCSA POC: CA Motor Carrier Division Administrator Address: Commercial Vehicle Section Address: 1325 J Street, Suite 1540

Commercial Vehicle Section Address: 1325 J Street, Suite 1540 P.O. Box 942898 Sacramento, CA 95814

**Phone:** (916) 843-3400 **Phone:** (916) 930-2760 **Fax:** (916) 322-3154 **Fax:** (916) 930-2778

Web Address: www.chp.ca.gov

Sacramento, CA 94298-0001

## TABLE 16. – <u>California – Restricted HM routes</u>

Desig- nation Date	Route Order	Route Description	City	County	Restriction(s) (0,1,2,3,4,5,6,7,8,9,i)
10/28/92	A	No person shall drive or permit the driving of any vehicle transporting commodities listed in Section 13 CCR 1150 upon any highway not designated by this article. For pickup and delivery not over designated routes, the route selected must be the shortest-distance route from the pickup location to the nearest designated route entry location, and the shortest-distance route to the delivery location from the nearest designated route exit location.			1
01/01/95	В	State 75 [Coronado Toll Bridge] from Mile Post 20.28 to Mile Post R22.26 Junction 5 [San Diego County]	San Diego	San Diego	1,2,3,4
		No flammables/corrosives or explosives on Coronado Bay Bridge (otherwise route is terminal access)			
06/29/00	С	Sepulveda Blvd. [tunnel] from Interstate 105/Imperial Highway to W. Century Blvd. [Restriction for Tank Vehicles]	Los Angeles	Los Angeles	1,2,3,4,5,6,8
10/28/92	D	State 118 from State 232 [Oxnard] to Los Angeles [western county line]			1

		TABLE 16. – <u>California – Restric</u>	eted HM routes	<u>3</u>	
Desig- nation Date	Route Order	Route Description	City	County	Restriction(s) (0,1,2,3,4,5,6,7,8,9,i)
01/01/95	E	State 154 from State 246 [MP 8.11- Santa Ynez] to US 101 [near Los Olivos]		Santa Barbara	0
		No hazardous materials or waste except pickup and delivery (otherwise, from R8.11 to R9.97 is Terminal Access and from R9.97 to 32.29 is California Legal)			
1968	F	Monterey Traffic Underpass from Washington St. to Lighthouse Ave. [Alternate route: Pacific St. to Del Monte Ave.]	Monterey	Monterey	0
03/26/13	G	State 1 Tom Lantos Tunnel (Devil's Slide Tunnel)	Pacifica	San Mateo	1, 2, 3
		No explosives (Class 1), flammable gases (Division 2.1), or flammable and combustible liquids (Class 3).			
01/01/95	Н	State 84 from State 238 /Mission Blvd. [MP 10.83 - Fremont] to Interstate 680 [Sunol]		Alameda	0
		Trucks restricted from transporting hazardous materials and waste due to adjacent drinking water source (otherwise, route is Advisory 32)			
02/25/95	I	US 101/Golden Gate Bridge		San Francisco	1
		[Bridge escort required. No explosive laden trucks permitted on the bridge between 6:30-9:30 and 16:00-19:00 weekdays]			
01/01/95	J	Interstate 80 – SF-Oakland Bay Bridge from Mile Post 4.92 [San Francisco] to Mile Post 2.20 [Alameda County]	San Francisco		1, 2, 3, 4
		No flammable tank vehicles or explosives on SF-Oakland Bay Bridge (otherwise, route is National			

Network)

TABLE 16. – <u>California – Restricted HM routes</u>							
Route Order	Route Description	City	County	Restriction(s) (0,1,2,3,4,5,6,7,8,9,i)			
K	State 260 from Atlantic Ave. [MP R0.62-Alameda] to Interstate 880 [MP R1.92-Oakland] [Eastbound Webster St. Tube & Westbound Posey Tube]  Trucks restricted from transporting hazardous materials and waste through Webster and Posey		Alameda	0			
L	State 24 [Caldecott Tunnel] from Mile Post R5.89 [Alameda County] to Mile Post R0.35 [Contra Costa County]  [Transportation of an explosive substance, flammable liquid, liquefied petroleum gas, or poisonous gas in a tank truck, trailer, or semitrailer is allowed through the tunnel only between the hours of 3:00 AM and 5:00 AM.]			1, 2, 3			
M	Tennessee St. from Mare Island Way to Columbus Way.	Vallejo	Solano	1			
N	State 20 from State 29 [MP 8.32 - Upper Lake] to State 53 [MP 31.62 - Clearlake Oaks]  [No vehicles transporting hazardous materials or waste due to adjacent waters (otherwise, route is		Lake	0			
	Order  K  L	Route Order  Route Description  K State 260 from Atlantic Ave. [MP R0.62-Alameda] to Interstate 880 [MP R1.92- Oakland] [Eastbound Webster St. Tube & Westbound Posey Tube]  Trucks restricted from transporting hazardous materials and waste through Webster and Posey Tubes (otherwise, route is California Legal)  L State 24 [Caldecott Tunnel] from Mile Post R5.89 [Alameda County] to Mile Post R0.35 [Contra Costa County]  [Transportation of an explosive substance, flammable liquid, liquefied petroleum gas, or poisonous gas in a tank truck, trailer, or semitrailer is allowed through the tunnel only between the hours of 3:00 AM and 5:00 AM.] Otherwise route is National Network.  M Tennessee St. from Mare Island Way to Columbus Way.  N State 20 from State 29 [MP 8.32 - Upper Lake] to State 53 [MP 31.62 - Clearlake Oaks]	Route Order  Route Description  City  K State 260 from Atlantic Ave. [MP R0.62- Alameda] to Interstate 880 [MP R1.92- Oakland] [Eastbound Webster St. Tube & Westbound Posey Tube]  Trucks restricted from transporting hazardous materials and waste through Webster and Posey Tubes (otherwise, route is California Legal)  L State 24 [Caldecott Tunnel] from Mile Post R5.89 [Alameda County] to Mile Post R0.35 [Contra Costa County]  [Transportation of an explosive substance, flammable liquid, liquefied petroleum gas, or poisonous gas in a tank truck, trailer, or semi- trailer is allowed through the tunnel only between the hours of 3:00 AM and 5:00 AM.] Otherwise route is National Network.  M Tennessee St. from Mare Island Way to Columbus Way.  N State 20 from State 29 [MP 8.32 - Upper Lake] to State 53 [MP 31.62 - Clearlake Oaks]  [No vehicles transporting hazardous materials or waste due to adjacent waters (otherwise, route is	Route Order  Route Description  City  County  K  State 260 from Atlantic Ave. [MP R0.62- Alameda] to Interstate 880 [MP R1.92- Oakland] [Eastbound Webster St. Tube & Westbound Posey Tube]  Trucks restricted from transporting hazardous materials and waste through Webster and Posey Tubes (otherwise, route is California Legal)  L  State 24 [Caldecott Tunnel] from Mile Post R5.89 [Alameda County] to Mile Post R0.35 [Contra Costa County]  [Transportation of an explosive substance, flammable liquid, liquefied petroleum gas, or poisonous gas in a tank truck, trailer, or semi- trailer is allowed through the tunnel only between the hours of 3:00 AM and 5:00 AM.]  Otherwise route is National Network.  M  Tennessee St. from Mare Island Way to Columbus Way.  N  State 20 from State 29 [MP 8.32 - Upper Lake] to State 53 [MP 31.62 - Clearlake Oaks]  [No vehicles transporting hazardous materials or waste due to adjacent waters (otherwise, route is			

# TABLE 17. – <u>California – Designated HRCQ/RAM routes</u>

Desig- nation Date	Route Order	Route Description	City	County	Designation(s) (A,B,I,P)	FMCSA QA Comment
10/19/94	A	Interstate 5 from Mexican Border [MP 0] to Interstate 805 [MP 1 - San Ysidro]			P	This route will be considered by the California Highway Patrol for updates in a future rulemaking.

TABLE 17. – California – Designated HRCQ/RAM routes

	TABLE 17. – California – Designated HRCQ/RAM routes								
Desig- nation Date	Route Order	Route Description	City	County	Designation(s) (A,B,I,P)	FMCSA QA Comment			
10/19/94	B1	Interstate 805 from Interstate 5 [Torrey Pines] to Interstate 5 [San Ysidro]		San Diego	P	This route will be considered by the California Highway Patrol for updates in a future rulemaking.			
10/19/94	B2	Interstate 5 from State 78 [MP 51 - Carlsbad] to Interstate 805 [MP 31- Torrey Pines]			P				
10/19/94	B2A	Interstate 15 from State 163 to Interstate 8	San Diego	San Diego	P				
10/19/94	B2B	Interstate 8 from Arizona to Interstate 5 [San Diego]			P				
10/19/94	В3	Interstate 5 from Interstate 405 [MP 93- Irvine] to State 78 [MP 78 - Carlsbad]			P				
10/19/94	B3A	Interstate 15 from State 60 [Mira Loma] to State 163 [San Diego]			P				
10/19/94	B4	Interstate 5 from Interstate 605 [MP 123 - Santa Fe Springs] to Interstate 405 [MP 93-Irvine]			P				
10/19/94	B4A	Interstate 15 from Nevada border to State 60 [Mira Loma]			P				
10/19/94	B5	Interstate 605 from Interstate 210 [Duarte] to Interstate 5 [Santa Fe Springs]		Los Angeles	P				
10/19/94	B5A-1.0	Interstate 40 from Arizona to Interstate 15 [Barstow]			P				
10/19/94	B6A-1.0	Interstate 10 from Arizona to Interstate 605 [Baldwin Park]			P				
10/19/94	B6A-2.0	Interstate 210 from Interstate 5 [Sylmar] to State 57 [Glendora]		Los Angeles	P				

Desig- nation Date	Route Order	Route Description	City	County	Designation(s) (A,B,I,P)	FMCSA QA Comment
10/19/94	B7A-2.0	Interstate 5 from Oregon [MP 796] to Interstate 210 [MP 160 - Sylmar]			Р	
10/19/94	C1	Interstate 280 from Interstate 680 [in San Jose] to Interstate 380 [in San Francisco]			Р	
10/19/94	C2	Interstate 680 from Interstate 80 [Cordelia Junction, Fairfield] to Interstate 280 [San Jose]			P	
10/19/94	D1	Interstate 880 from Interstate 980 [Oakland] to Interstate 238 [San Leandro]		Alameda	P	
10/19/94	D2A	Interstate 980 from Interstate 580 to Interstate 880	Oakland	Alameda	P	
10/19/94	E	Interstate 238 from Interstate 580 [Ashland] to Interstate 880 [San Leandro]		Alameda	P	
10/19/94	F1	Interstate 580 from Interstate 5 [Southwest of Tracy] to Interstate 680 [in Dublin]			P	
10/19/94	F2A	Interstate 205 from Interstate 5 [Lanthrop] to Interstate 580 [Alameda County]"			P	
10/19/94	G	Interstate 80 from Nevada to Interstate 580 [north of Oakland]			P	

10/28/92 A3B

State 94 from Interstate 5 to

Interstate 8

		TABLE 18. – <u>Californi</u>	a – Designated	d NRHM routes		
Desig- nation Date	Route Order	Route Description	City	County	Designation(s) (A,B, I,P)	FMCSA QA Comment
10/28/92 (B) 04/16/92 (I)	Al	Interstate 5 from Mexican Border [MP 0] to Interstate 805 [MP 1 - San Ysidro]	San Diego	San Diego	B,I	This route will be considered by the California Highway Patrol for updates in a future rulemaking.
10/28/92	A2	Interstate 805 from Interstate 5 [Torrey Pines] to Interstate 5 [San Ysidro]		San Diego	В	This route will be considered by the California Highway Patrol for updates in a future rulemaking.
04/16/92	A2	Interstate 805 [San Diego] from SR 163 [San Diego] to Interstate 8 [San Diego]	San Diego	San Diego	I	
10/28/92	A2A	Interstate 5 from Interstate 805 [MP 31 - Torrey Pines] to State 805 [San Ysidro]	San Diego	San Diego	В	This route will be considered by the California Highway Patrol for updates in a future rulemaking.
10/28/92	A3	Interstate 5 from State 78 [MP 51 - Carlsbad] to Interstate 805 [MP 31-Torrey Pines]		San Diego	В	-
10/28/92	<b>A3A-1</b> .0	State 75 from Interstate 5 [San Diego] to R. H. Dana Place [Coronado]		San Diego	В	
10/28/92	<b>A3A-2</b> .0	State 15 from State 94 to Interstate 5	San Diego	San Diego	В	
04/16/92	<b>A3A-3</b> .0	Interstate 8 from Arizona to Interstate 805 [San Diego]			I	
10/28/92	<b>A3A-3</b> .0	Interstate 8 from Arizona to end of road [San Diego] at the intersection of Sunset Cliffs Blvd./Nimitz Blvd.			В	

San Diego

San Diego

В

		Federal Register/Vol. 80, No. 83	2 / Wednesda	y, April 29, 20	15 / Notices	23887
		TABLE 18. – California	a – Designated	NRHM routes		
Desig- nation Date	Route Order	Route Description	City	County	Designation(s) (A,B, I,P)	FMCSA QA Comment
10/28/92 (B) 04/16/92 (I)	A4	Interstate 5 from Interstate 405 [MP 93- Irvine] to State 78 [MP 78 - Carlsbad]			B,I	
10/28/92	<b>A4A-1</b> .0	R.H. Dana Place from State 75 to Ocean Blvd.	San Diego	San Diego	В	
10/28/92	A4A- 3.0-A	State 163 from Interstate 8 to Interstate 15	San Diego	San Diego	В	
04/16/92	A4A- 3.0-A	State 163 from Interstate 15 to Interstate 805	San Diego	San Diego	I	
04/16/92	A4A- 3.0-B	Interstate 15 from State 60 [Mira Loma] to State 163 [San Diego]			I	This route will be considered by the California Highway Patrol for updates in a future rulemaking.
10/28/92	A4A- 3.0-B	Interstate 15 from State 91 [Corona] and Interstate 8 [San Diego]			В	
10/28/92	A4A- 3.0-C	State 98 from Interstate 8 [MP 88-Ocotillo] to Interstate 8 [MP 144 - Warren H. Brock Reservoir]		Imperial	В	This route will be considered by the California Highway Patrol for updates in a future rulemaking.
10/28/92 (B) 04/16/92 (I)	A4A- 3.0-D	CR S30/ Forrester Rd. from State 86 [Westmorland] to Interstate 8 [El Centro]		Imperial	B,I	This route will be considered by the California Highway Patrol for updates in a future rulemaking.
10/28/92	A4B-1.0	State 125 from State 94 to Interstate 8	La Mesa	San Diego	В	

San Diego

I

State 78 from Interstate 5

[Escondido]

[Oceanside] to Interstate 15

04/16/92 A4C

TABLE 18. – California – Designated NRHM routes						
Desig- nation Date	Route Order	Route Description	City	County	Designation(s) (A,B, I,P)	FMCSA QA Comment
10/28/92	A5	Interstate 5 from Interstate 605 [MP 123 - Santa Fe Springs] to Interstate 405 [MP 93-Irvine]			В	
10/28/92	A5A-1.0	Ocean Blvd. from R. H. Dana Place to North Island Naval Air Station	Coro-nado	San Diego	В	
10/28/92 (B) 04/16/92 (I)	A5A- 3.0-B	Interstate 15 from Nevada border to State 60 [Mira Loma]			B,I	
10/28/92	A5A- 3.0-B1	Interstate 215 from Interstate 15 [San Bernardino] to Interstate 15 [Murietta]			В	
10/28/92	A5A- 3.0-C1	Railroad Blvd./ River Rd. from State 98 to U.S. Customs Compound [at Mexico]	Cal-exico	Imperial	В	This route will be considered by the California Highway Patrol for removal in a future rulemaking.
10/28/92	A5A- 3.0-C2	State 111 from Interstate 8 [El Centro] to State 98 [Calexico]		Imperial	В	This route will be considered by the California Highway Patrol for updates in a future rulemaking.
10/28/92 (B) 04/16/92 (I)	A5A- 3.0-D	State 86 [Indio] to CR S30 / Forrester Rd. [Westmorland]			B,I	This route will be considered by the California Highway Patrol for updates in a future rulemaking.
10/28/92	A5D	State 76 from Interstate 5 [Oceanside] to Interstate 15 [Fallbrook]		San Diego	В	
10/28/92 (B) 04/16/92 (I)	A5E	Interstate 405 from Interstate 5 [North Valley] to Interstate 5 [Irvine]			B,I	

TABLE 18. – California – Designated NRHM routes						
Desig- nation Date	Route Order	Route Description	City	County	Designation(s) (A,B, I,P)	FMCSA QA Comment
10/28/92	A6	Interstate 5 from Interstate 405 [MP158- North Valley] to Interstate 605 [MP 123- Santa Fe Springs]		Los Angeles	В	
10/28/92	A6A- 3.0-B2	US 395 from Oregon to US 6 [Bishop]			В	
		[NOTE: US 395 enters Nevada and returns into California near Topaz]				
10/28/92 (B) 04/16/92	A6A- 3.0-B2	US 395 from US 6 [Bishop] to Interstate 15 [Hesperia]			B,I	
(I)		[NOTE: US 395 enters Nevada and returns into California in the mideastern section]				
10/28/92 (B) 04/16/92 (I)	A6A- 3.0-B3	Lenwood Rd. from State 58 to Interstate 15		San Bernardino	B,I	This route will be considered by the California Highway Patrol for removal in a future rulemaking.
10/28/92 (B) 04/16/92 (I)	A6A- 3.0-B4	Interstate 40 from Arizona to Interstate 15 [Barstow]			B,I	
10/28/92	A6A- 3.0-B5	Fort Irwin Rd. from Interstate 15 to Fort Irwin	Barstow	San Bernardino	В	
10/28/92	A6A- 3.0-B6	State 127 from Nevada to Interstate 15 [Baker]			В	
10/28/92	<b>A6D-1</b> .0	CR- S13 from Interstate 15 to State 76	Fall-brook	San Diego	В	This route will be considered by the California Highway Patrol for updates in a future rulemaking.
10/28/92	A6E-1.0	State 55 from Interstate 405 [Costa Mesa] to State 91 [Anaheim]		Orange	В	

TABLE 18. – California – Designated NRHM routes						
Desig- nation Date	Route Order	Route Description	City	County	Designation(s) (A,B, I,P)	FMCSA QA Comment
10/28/92	A6E-2.0	State 22/Garden Grove Freeway from State 1 [Seal Beach] to State 55 [Orange]		Orange	В	
10/28/92	A6E-3.0	Seal Beach Blvd. from Interstate 405 to Electric Ave	Seal Beach	Orange	В	
10/28/92	A6E-4.0	Interstate 605 from Interstate 210 to Interstate 405	Los Angeles	Los Angeles	В	
10/28/92	A6E-5.0	Interstate 105 from Interstate 405 [Hawthorne] to Interstate 605 [Norwalk]		Los Angeles	В	
04/16/92	A6E-6.0	Interstate 10 from Arizona to State 60 [Beaumont]			I	
10/28/92	A6E-6.0	Interstate 10 from Interstate 405 [Los Angeles] to Arizona			В	
04/16/92	A6E-7.0	US 101 from State 34/Lewis Rd. [Camarillo] to Interstate 405 [Sherman Oaks, Los Angeles]			I	
10/28/92	A6E-8.0	State 118 from Interstate 405 [Mission Hills, Los Angeles] to L.A. county line [Chatsworth]	Los Angeles	Los Angeles	В	
10/28/92	A6F	State 57 from Interstate 5 [Orange] to Interstate 210 [Glendora]		Los Angeles	В	
10/28/92 (B) 04/16/92 (I)	A7	Interstate 5 from Interstate 210 [MP 160] to Interstate 405 [MP 158]	Sylmar	Los Angeles	B,I	
10/28/92	A7A- 3.0-B2A	State 190 [Olancha] from US 395 to State 127 [Death Valley Junction]			В	
10/28/92	A7A- 3.0-B2B	State 136 from US 395 to State 190	Lone Pine	Inyo	В	
10/28/92 (B) 04/16/92 (I)	A7A- 3.0-B2C	US 6 from Nevada to US 395 [Bishop]			B,I	
10/28/92	A7A- 3.0-B2D	State 167/Pole Line Rd. from Nevada to US 395 [Mono City]			В	

TABLE 18. – California – Designated NRHM routes						
Desig- nation Date	Route Order	Route Description	City	County	Designation(s) (A,B, I,P)	FMCSA QA Comment
10/28/92	A7A- 3.0-B4- A	A St. from National Trails Hwy/Historical US-66 to Interstate 40		San Bernardino	В	
10/28/92	A7E-6.0- A	Interstate 110 from Interstate 10 [Pico Union] to State 47 [San Pedro]		Los Angeles	В	
10/28/92	A7E-6.0- B	Interstate 710 from Interstate 10 to Interstate 405	Los Angeles	Los Angeles	В	
10/28/92	A7E-6.0- C	Alabama St. from Interstate 10 [Redlands] to San Bernardino International Airport [San Bernardino]		San Bernardino	В	
10/28/92	A7E-6.0- D	State 62 [Desert Hot Springs] from Interstate 10 to Arizona			В	
10/28/92	A7E-6.0- E	State 177 from State 62 to Interstate 10	Desert Center	Riverside	В	
10/28/92 (B) 04/16/92 (I)	A7E-6.0- F	US 95 from Nevada to Interstate 10 [Blythe]			B,I	
04/16/92	A7E-8.0	State 27/Topanga Canyon Blvd. from State 118 to Chatsworth St.	Chats-worth	Los Angeles	I	
10/28/92	A7G	State 60 from Interstate 5 [Los Angeles] to Interstate 10 [Beaumont]			В	
04/16/92	A7G	State 60 from Interstate 605 [South El Monte] to Interstate 10 [Beaumont]			I	
10/28/92	A7H	State 2 from Interstate 5 to Interstate 210	Los Angeles	Los Angeles	В	
10/28/92	A7I	State 134 from Interstate 5 to Interstate 210	Los Angeles	Los Angeles	В	
10/28/92	A7J	State 118 from Interstate 5 to Interstate 210	Los Angeles	Los Angeles	В	

TABLE 18. – California	- Designated	NRHM routes		
oute Description	City	County	Designation(s) (A,B, I,P)	FMCSA QA Commen

Desig- nation Date	Route Order	Route Description	City	County	Designation(s) (A,B, I,P)	FMCSA QA Comment
10/28/92 (B) 04/16/92 (I)	A8	Interstate 5 from Oregon [MP 796] to Interstate 210 [MP 160 - Sylmar]			B,I	
10/28/92	A8A- 3.0-B2E	State 89 from State 49 [Sierraville] to US 395 [Topaz]			В	
10/28/92	A8A- 3.0-B2F	CR A3/Standish-Buntingville Rd. from US 395 [Standish] to US 395 [Buntingville]		Lassen	В	
10/28/92	A8A- 3.0-B4- A	Daggett-Yermo Rd. from Interstate 15 [Yermo] to National Trails Hwy./Historical US-66		San Bernardino	В	
10/28/92	A8E-6.0- A	State 47 from Interstate 110 to Navy Way	San Pedro	Los Angeles	В	
04/16/92	A8E-6.0- B1	State 91 from Interstate 605 to Interstate 710	Los Angeles	Los Angeles	I	
04/16/92	A8E-6.0- B2	Interstate 710 from Interstate 5 [Commerce] to Port of Long Beach [Long Beach]		Los Angeles	I	
10/28/92	A8E-6.0- C1	W. Lugonia Ave from Alabama St. to Orange St.	Red-lands	San Bernardino	В	
10/28/92	A8E-6.0- D1	Adobe Rd. from Amboy Rd. to State 62	Twentynine Palms	San Bernardino	В	
04/16/92	A8J	State 118 from Interstate 405 [Mission Hills] to State 27 [Chatsworth]		Los Angeles	I	
10/28/92	A8L	Interstate 210 from Interstate 5 [Sylmar] to State 57 [Glendora]		Los Angeles	В	
10/28/92	A9A- 3.0-B2E- 1.0	State 88 from State 89 [Woodfords] to Nevada		Alpine	В	
10/28/92	A9AA	State 44 from Interstate 5 [Redding] to State 36 [Susanville]		Lassen	В	
10/28/92 (B) 04/16/92 (I)	A9AB	US 97 from Oregon to Interstate 5 [Weed}		Siskiyou	B,I	

		Federal Register/Vol. 80, No. 83	2 / Wednesday	y, April 29, 20	015 / Notices	23893
		TABLE 18. – California	a – Designated	NRHM routes		
Desig- nation Date	Route Order	Route Description	City	County	Designation(s) (A,B, I,P)	FMCSA QA Comment
10/28/92	A9E-6.0- B1	State 91 from Interstate 605 [Cerritos] to State 215 [Riverside]			В	
04/16/92	A9E-6.0- B1A	Interstate 605 from State 60 [City of Industry] to State 91 [Cerritos]		Los Angeles	I	
10/28/92	A9E-6.0- C1	E. Lugonia Ave./ State 38 from Orange St. to N. Wabash Ave.	Red-lands	San Bernardino	В	
10/28/92	A9E-6.0- D1	Amboy Rd. from National Trails Highway [Amboy] to Adobe Rd. [Twentynine Palms]		San Bernardino	В	
04/16/92	A9M	State 14 from US 395 [Indian Wells] to State 138 [Lancaster]			I	
10/28/92	A9M	State 14 from US 395 [Indian Wells] to Interstate 5 [Santa Clarita]			В	
04/16/92	A9N	State 126 from Interstate 5 [Castaic Junction] to Santa Paula [western boundary]			I	
10/28/92	A9N	State 126 from Interstate 5 [Castaic Junction] to State 118 [Saticoy]			В	
04/16/92	A90	State 138 from Interstate 5 [Gorman] to State 14 [Lancaster]		Los Angeles	I	
10/28/92	A9O	State 138 from Interstate 5 [Gorman] to Interstate 15 [Cajon Junction]			В	
10/28/92 (B) 04/16/92 (I)	A9P	State 166 from Interstate 5 [Mettler] to US 101/State 166 to E. Main St. [Santa Maria]			B,I	
10/28/92	A9Q	State 99 from State 36 [Red Bluff] to Interstate 5 [MP 217-Mettler]			В	
04/16/92	A9Q	State 99 from State 46 [Famoso] to McFarland [northern city boundary]			I	
10/28/92	A9R	State 223 from Interstate 5 [Bakersfield] to State 58 [Caliente]		Kern	В	
10/28/92	A9S	State 119 from State 99 to Interstate	Bakers-field	Kern	В	

В

State 140 from State 49 [Mariposa] to Interstate 5 [Gustine]

10/28/92 A9T

TABLE 18. – California – Designated NRHM routes						
Desig- nation Date	Route Order	Route Description	City	County	Designation(s) FMCSA (A,B, I,P) QA Comment	
10/28/92	A9U	Kasson Rd. from Interstate 205B/11th St. to Interstate 5	Tracy	San Joaquin	В	
10/28/92	A9V	State 120 from Interstate 5 [Lathrop] to Yosemite National Park			В	
10/28/92	A9W	Twin Cities Rd./ E13 from State 99 [Galt] To Interstate 5 [MP 497- Elk Grove]		Sacramento	В	
10/28/92	A9X	CR E8 [Road 102] from Interstate 5 [Woodland] to State 113 [Knights Landing]		Yolo	В	
10/28/92	A9Y	State 32 from State 36/89 [Mill Creek] to Interstate 5 [Orland]			В	
10/28/92	A9Z	State 36 from Interstate 5 [Red Bluff] to US 395 [Susanville]			В	
10/28/92	A10E- 6.0-B1A	State 71 from Interstate 10 [Pomona] to State 91 [Corona]			В	
10/28/92	A10E- 6.0-C1	Menton Blvd./State 38 from Crafton Ave. to N. Wabash Ave.	Men-tone	San Bernardino	В	
10/28/92	A10E- 6.0-D1A	National Trails Hwy./State 66 from Interstate 40 [Ludlow] to Interstate 40 [Fenner]		San Bernardino	В	
10/28/92	A10N	State 118 from State 126 to State 232	Saticoy	Ventura	В	
10/28/92	A10O- 1.0	State 18 from State 138 [Llano] to US 395 [Adelanto]			В	
10/28/92	A10P- 1.0	State 33 from Interstate 5 [Tracy] to State 166 [Maricopa]			В	
04/16/92	A10P- 2.0	US 101 from Healdsburg [northern city boundary] to State 37 [Novato]		Marin	I	
10/28/92	A10P- 2.0	US 101 from Oregon to State 246 [Buellton]		Sonoma	В	

I

US 101 from State 166 [Nipomo] to State 246 [Buellton]

04/16/92 A10P-

2.0

		TABLE 18. – California	a – Designated	NRHM routes		
Desig- nation Date	Route Order	Route Description	City	County	Designation(s) (A,B, I,P)	FMCSA QA Comment
02/25/95	A10P- 2.0	US 101 [Golden Gate Bridge] from Marin/San Francisco [County Line - North End] to Toll Plaza [South End]		San Francisco	В	
		[Route is restricted from 6:30-9:30 and 16:00-19:00 weekdays. Separate entry is included in table for RESTRICTION.]				
10/28/92	A10Q- 1.0	State 65 from State 198 [Exeter] to State 99 [Oildale]			В	
10/28/92	A10Q- 2.0	State 43 from State 99 [Selma] to State 58 [Rosedale]			В	
10/28/92	A10Q- 3.0	W. Jensen Ave. / E. Jensen Ave. from S. Marks Ave. to State 99	Fresno	Fresno	В	
10/28/92	A10Q- 4.0	State 145 from State 99 to State 41	Madera	Madera	В	
10/28/92	A10Q- 5.0	State 26 from State 99 [Stockton] to State 49 [Mokelumne Hill]			В	
10/28/92	A10Q- 6.0	State 88 from State 99 [MP 269 - Stockton] to State 49 [Martell]			В	
10/28/92	A10Q- 7.0	State 70 from State 99 [Pleasant Grove] to US 395 [Hallelujah Junction, east of Chilcoot-Vinton]			В	
10/28/92	A10Q- 8.0	State 149 from State 99 to State 70	Oroville	Butte	В	
10/28/92	A10T	State 49 from State 70 [Vinton] to State 140 [Mariposa]			В	
10/28/92	A10U	Grant Line Rd./CR-J4 from Byron Rd./CR-J4 to Interstate 205B/11th St.	Tracy	San Joaquin	В	
10/28/92	A10X	State 113 from State 99 [Woodland] to CR E8 / Road 102 [Yuba City]			В	
10/28/92	A10Z- 1.0	State 139 from Oregon to State 36 [Susanville]			В	

		TABLE 18. – <u>California</u>	a – Designated	NRHM routes		
Desig- nation Date	Route Order	Route Description	City	County	Designation(s) (A,B, I,P)	FMCSA QA Comment
10/28/92	A11E- 6.0-C1	Crafton Ave. from Sand Canyon Rd. to Lockheed Propulsion	Mentone	San Bernardino	В	This route will be considered by the California Highway Patrol for removal in a future rulemaking.
10/28/92	AllN	State 232 from State 118 [Saticoy] to US 101 [Oxnard]		Ventura	В	
10/28/92	A11 <b>O</b> - 1.0	Bear Valley Rd. from US 395 [Victorville] to State 18 [Apple Valley]		San Bernardino	В	
10/28/92	A11 <b>P-</b> 1.0	Ahem Rd. from S. Bird Rd. to Interstate 5	Tracy	San Joaquin	В	
04/16/92	A11P- 1.0-A	State 58 from State 14 [Mojave] to Interstate 15 [Barstow]			I	
10/28/92	A11P- 1.0-A	State 58 from State 33 [McKittrick] to Interstate 15 [Barstow]			В	This route will be considered by the California Highway Patrol for updates in a future rulemaking.
10/28/92	A11P- 1.0-B	State 180 from State 33 [Mendota] to Marks Ave. [Fresno]		Fresno	В	
10/28/92	A11P- 1.0-C	State 132 from Interstate 580 [Tracy] to State 49 [Coulterville]			В	
10/28/92	A11P- 2.0-A	State 246 from State 1 [Lompoc] to US 101 [Buellton]		Santa Barbara	В	
04/16/92	A11P- 2.0-B	State 246 from US 101 [Buellton] to Purisima Rd. [Lompoc]		Santa Barbara	I	
04/16/92	A11 <b>P-</b> 2.0-C	State 46 from Interstate 5 [Lost Hills] to State 99 [McFarland]		Kern	I	
10/28/92	A11P- 2.0-C	State 46 from US 101 [Paso Robles] to State 99 [McFarland]			В	
10/28/92	A11P- 2.0-D	CR G18 from CR G14 [Lockwood] to US 101 [Bradley]		Monterey	В	

TABLE 18 -	California -	Designated	NRHM routes
TADLE 10.	Camoina –	DUSIEHARU	TATE TATE TOUTO

		TABLE 18. – <u>Californi</u>	a – Designated	d NRHM routes		
Desig- nation Date	Route Order	Route Description	City	County	Designation(s) (A,B, I,P)	FMCSA QA Comment
10/28/92	A11P- 2.0-E	State 198 from US 101 [San Lucas] to State 99 [Visalia]			В	
10/28/92	A11P- 2.0-F	State 25 from US 101 [Gilroy] to State 156 [Hollister]			В	
04/16/92	A11P- 2.0-G	State 152/Pacheco Pass Highway from Interstate 5 [Los Banos] to State 101 [Gilroy]			I	
10/28/92	A11P- 2.0-G	State 152/Pacheco Pass Highway from US 101 [Gilroy] to State 99 [Fairmead]			В	
10/28/92	A11P- 2.0-H	State 85 from Interstate 280 [Cupertino] to US 101 [Mountain View]		Santa Clara	В	
10/28/92	A11P- 2.0-I	Interstate 280 from US 1010 [San Francisco] to Interstate 680/US 101 [San Jose]			В	
04/16/92	A11P- 2.0-J	Interstate 680 from Interstate 80 [Cordelia Junction, Fairfield] to Interstate 580 [Dublin]			I	
10/28/92	A11P- 2.0-J	Interstate 680 [Cordelia Junction, Fairfield] to US 101 [San Jose]			В	
10/28/92	A11P- 2.0-K	State 237 from Interstate 680 [Milpitas] to US 101 [Sunnyvale]		Santa Clara	В	
10/28/92	A11P- 2.0-L	State 92 from US 101 to Interstate 280	San Mateo	San Mateo	В	
10/28/92	A11P- 2.0-M	3rd St. [San Francisco Bay] from US 101 to Cesar Chavez St.	San Francisco		В	This route will be considered by the California Highway Patrol for removal in a future rulemaking.
10/28/92	A11P- 2.0-N	State 1 from US 101 [Presidio, San Francisco] to the Tom Lantos Tunnels [north entrance, Pacifica]			В	
10/28/92	A11P- 2.0-O	State 1 from US 101 [Leggett, Mendocino County] to US 101 [Manzanita, Marin County]			В	

TABLE 18. – California – Designated NRHM routes

		TABLE 18. – <u>Californi</u>	a – Designated	d NRHM routes		
Desig- nation Date	Route Order	Route Description	City	County	Designation(s) (A,B, I,P)	FMCSA QA Comment
10/28/92 (B) 04/16/92 (I)	A11P- 2.0-P	State 37 from US 101 [City of Novato] to Interstate 80 [MP 32 City of Vallejo]			B,I	
10/28/92	A11P- 2.0-Q	State 299 from US 101 [Arcata] to Nevada			В	
10/28/92	A11P- 2.0-R	US 199 from Oregon to US 101 [Crescent City]		Del Norte	В	
10/28/92	A11Q- 1.0	State 245 from State 201 [Elderwood] to State 198 [Exeter]		Tulare	В	
10/28/92	A11Q- 1.0-A	State 198 from State 65 [Visalia] to the Sequoia National Park		Tulare	В	
10/28/92	A11Q- 3.0	S. Marks Ave. from State 180 to W. Jensen Ave.	Fresno	Fresno	В	
10/28/92	A11Q- 4.0	State 41 from State 145 [Madera] to Yosemite National Park			В	
10/28/92	A11Q- 7.0-A	State 89 from Interstate 5 [Mount Shasta] to State 80/State 70 to State 70 [Blairsden]			В	
10/28/92	A11U	Byron Hwy./CR-J4 from Grant Line Rd. [Tracy] to Byron Hwy./Byron- Bethany Rd./CR-J4 to State 4 [Byron]			В	
10/28/92	A11U- 1.0	Interstate 205 from Interstate 5 [Lanthrop] to Interstate 580 [Alameda County]			В	
10/28/92	A11Z- 1.0-A	Termo-Grasshopper Rd. from State 139 to US 395	Termo	Lassen	В	
10/28/92		Sand Canyon Rd. from Crafton Ave. to Interstate 10	Red-lands	San Bernardino	В	This route will be considered by the California Highway Patrol for updates in a future rulemaking.
10/28/92	A12N	US 101 from State 232 [Oxnard] to Las Posas Rd [Camarillo]			В	

		TABLE 18. – California	a – Designated	NRHM routes		
Desig- nation Date	Route Order	Route Description	City	County	Designation(s) (A,B, I,P)	FMCSA QA Comment
10/28/92	A12O- 1.0	State 18 from Bear Valley Rd. [Apple Valley] to Old Woman Springs Rd. [Lucerne Valley]		San Bernardino	В	
10/28/92	A12P- 1.0	S. Bird Rd. from Interstate 205B/11th St. to Ahern Rd.	Tracy	San Joaquin	В	
10/28/92	A12P- 1.0-A1	Old State 58 from State 58 [Hinkley] to Interstate 15 [Barstow]		San Bernardino	В	This route will be considered by the California Highway Patrol for removal in a future rulemaking.
10/28/92	A12P- 1.0-C	Chrisman Rd. from Interstate 205B/11th St. to Interstate 580	Tracy	San Joaquin	В	
10/28/92	A12P- 1.0-C1	State 108 from State 132 [Modesto] to US 395 [Sonora Junction]			В	
10/28/92	A12P- 2.0-A	State 1 from State 246 [Lompoc] to US 101 [Las Cruces]			В	
10/28/92	A12P- 2.0-A1	Mission Gate Rd. from Purisima Rd. to State 246	Lompoc	Santa Barbara	В	
10/28/92 (B) 04/16/92 (I)	A12P- 2.0-B	Purisima Rd. from State 246 to State 1	Lompoc	Santa Barbara	B,I	
10/28/92	A12P- 2.0-C1	State 41 from State 46 [Cholame] to E. Jensen Ave. [Fresno]			В	
10/28/92	A12P- 2.0-D	CR G14/Jolon Rd. from US 101 [King City] to CR G18 [Lockwood]		Monterey	В	
10/28/92	A12P- 2.0-J1	Interstate 580 from Interstate 236 [Ashland] to Interstate 680 [Dublin]			В	
10/28/92 (B) 04/16/92 (I)	A12P- 2.0-J2	Interstate 580 from Interstate 5 [Southwest of Tracy] to Interstate 680 [in Dublin]			B,I	
04/16/92	A12P- 2.0-J3	State 242 from Interstate 680 to State 4	Concord	Contra Costa	I	

		TABLE 18. – California	a – Designated	NRHM routes		
Desig- nation Date	Route Order	Route Description	City	County	Designation(s) (A,B, I,P)	FMCSA QA Comment
04/16/92	A12P- 2.0-J4	State 4 from Interstate 680 [Pacheco] to Loveridge Rd. [Pittsburg]	,	Contra Costa	I	
10/28/92	A12P- 2.0-M1	Evans Ave. [San Francisco Bay] from 3rd St. to Jennings St.	San Francisco		В	This route will be considered by the California Highway Patrol for removal in a future rulemaking.
10/28/92	A12P- 2.0-M2	Cargo Way [San Francisco Bay] from 3rd St. to Jennings St.	San Fran- cisco		В	This route will be considered by the California Highway Patrol for removal in a future rulemaking.
10/28/92	A12P- 2.0-O1	State 128 from State 1 [Near Albion Mendocino County] to US 101 [Cloverdale Sonoma County]			В	
10/28/92	A12P- 2.0-O2	State 20 from State 1 [Fort Bragg] to State 29 [Upper Lake]		Mendocino	В	
10/28/92	A12P- 2.0-Q1	State 96 from State 299 [Willow Creek] to Interstate 5 [Yreka]			В	
10/28/92	A12P- 2.0-Q2	CR A2/Susanville Rd. from State 299 [Bieber] to State 139 [Adin]		Lassen	В	
10/28/92	A12Q- 1.0	State 201 from State 99 [Kingsburg] to State 245 [Elderwood]			В	
10/28/92	A12Q- 3.0	N. Marks Ave. from State 99 south to State 180	Fresno	Fresno	В	
10/28/92	A12Q- 7.0-A1	State 147 from State 36 [Westwood] to State 89 [Canyondam]			В	
10/28/92	A12U- 1.0-A	Mountain House Parkway from Byron Rd. to Interstate 580	Tracy	San Joaquin	В	
10/28/92	A13N	Las Posas Rd. from US 101 [Camarillo] to Naval Base Ventura County [Oxnard]		Ventura	В	

		Federal Register/Vol. 80, No. 8	2 / Wednesda	ay, April 29, 20	015 / Notices	23901
		TABLE 18. – California	a – Designated	d NRHM routes		
Desig- nation Date	Route Order	Route Description	City	County	Designation(s) (A,B, I,P)	FMCSA QA Comment
10/28/92	A13O- 1.0	Old Woman Springs Rd. from State 18 to State 247	Lucerne Valley	San Bernardino	В	
10/17/94	A13P- 1.0-C	Interstate 205B/11th St. from Chrisman Rd. to Interstate 5	Tracy	San Joaquin	В	
10/28/92	A13P- 2.0-B	State 1 from State 166 [Guadalupe] to Purisima Rd. [Lompoc]			В	
04/16/92	A13P- 2.0-B2	State 1 from Purisima Rd. to Santa Lucia Canyon Rd.	Lompoc	Santa Barbara	I	This route will be considered by the California Highway Patrol for updates in a future rulemaking.
10/28/92	A13P- 2.0-C1A	Grangeville Blvd. from State 41 to Lemoore Naval Air Station	Le-moore	Kings	В	
10/28/92	A13P- 2.0-J1	Interstate 238 from Interstate 580 [Ashland] to Interstate 880 [San Leandro]			В	
10/28/92	A13P- 2.0-M1	Hunters Point Blvd. [San Francisco Bay] from Evans Ave. to Innes Ave.	San Fran- cisco		В	This route will be considered by the California Highway Patrol for removal in a future rulemaking.
10/28/92	A13P- 2.0-M2	Jennings St. [San Francisco Bay] from Evans Ave. to Cargo Way	San Fran- cisco		В	This route will be considered by the California Highway Patrol for removal in a future rulemaking.
10/28/92	A13P- 2.0-O2	State 29 from State 20 [Upper Lake] to State 53 [Clear Lake]		Lake	В	

Fresno

В

State 63 from American Ave. [Orange Cove] to State 201 [Cutler]

10/28/92 A13Q-

1.0**-**A

		TABLE 18. – <u>California</u>	a – Designated	NRHM routes		
Desig- nation Date	Route Order	Route Description	City	County	Designation(s) (A,B, I,P)	FMCSA QA Comment
10/28/92	A14N- 1.0	E. Hueneme Rd. from S. Las Posas Rd. [Camarillo] to W. Hueneme Rd. to E. Port Hueneme Rd. to end of road at Port Hueneme Harbor [Hueneme]		Ventura	В	
10/28/92	A14N- 2.0	State 1 from Hueneme Rd. [Oxnard] to Las Posas Rd. [Camarillo]		Ventura	В	
10/28/92	A14O- 1.0	State 247 from Old Woman Springs Rd. [Lucerne Valley] to State 62 [Yucca Valley]		San Bernardino	В	
10/28/92	A14P- 2.0-B	State 166/ W. Main St. from Bonita School Rd. [Santa Maria] to State 1 [Guadalupe]		Santa Barbara	В	
10/28/92	A14P- 2.0-B1	Santa Lucia Canyon Rd. from State 1 to Lompoc Gate, Vandenberg AFB	Lompoc	Santa Barbara	В	
10/28/92	A14P- 2.0-M1	Innes Ave. [San Francisco Bay] from Hunters Point Blvd. to Hunters Pt. Naval Shipyards	San Fran- cisco		В	This route will be considered by the California Highway Patrol for removal in a future rulemaking.
10/28/92	A14P- 2.0-O2	State 53 from State 20 [Clearlake Oaks] to State 29 [Lower Lake]		Lake	В	
10/28/92	A14Q- 1.0-A	E. American Ave. from Cove Ave. [Squaw Valley] to State 63 [Orange Cove]		Fresno	В	

10/28/92	A15P- 2.0-B	Bonita School Rd. from Division St. [Nipomo] to State 166/W. Main St. [Santa Maria]			В
10/28/92	A15P- 2.0-O2	State 20 from State 53 [Clearlake Oaks] to Interstate 80 [MP 166 - Yuba Pass]			В
10/28/92	A15Q- 1.0-A	Cove Rd. from State 180 [Squaw Valley] to American Ave. [Orange Cove].		Fresno	В
10/28/92	A16P- 2.0-B	Division St. from State 1 to Bonita School Rd.	Nipomo	San Luis Obispo	В

TABLE 18	. – California – I	Designated	NRHM routes
TABLE IO.	. – Camonia – 1	JUSTEHIALUU	TAINT INTERNAL

Desig- nation Date	Route Order	Route Description	City	County	Designation(s) FMCSA (A,B, I,P) QA Comment
10/28/92	A16Q- 1.0-A	State 180 from McCall Ave [Sanger] to Cove Rd. [west of Squaw Valley]		Fresno	В
10/28/92	A17P- 2.0-B	State 1 from Tom Lantos Tunnel [south entrance, Pacifica] to Division St. [Guadalupe]			В
10/28/92	A17Q- 1.0-A	S. McCall Ave. from E. Jensen Ave. to State 180	Sanger	Fresno	В
10/28/92	A17Q- 1.0-A1	N. Academy Ave. from State 180 [Sanger] to State 168 [Clovis]		Fresno	В
10/28/92	A18P- 2.0-B3	State 68 from State 1 [Monterey] to US 101 [Salinas]			В
10/28/92	A18P- 2.0-B4	State 156 from State 1 [Castroville] to State 152/Pacheco Pass Highway [Hollister]			В
10/28/92	A18P- 2.0-B5	State 183 from State 1 [Castroville] to N. Main St. [Salinas]		Monterey	В
10/28/92	A18P- 2.0-B6	State 17 from Interstate 880/Interstate 280 [San Jose] to State 1 [Santa Cruz]			В
10/28/92	A18Q- 1.0-A	E. Jensen Ave. from S. Chestnut Ave. [Fresno] to S. McCall Ave. [Sanger]		Fresno	В
10/28/92	A18Q- 1.0-A1	State 168 from N. Academy Ave [Clovis] to Huntington Lake Rd./Big Creek Rd. [Lakeshore]			В
10/28/92	A19P- 2.0-B6	Interstate 880 from Interstate 280 [San Jose] to Market St. [Oakland]			В
10/28/92	A19Q- 1.0-A	S. Chestnut Ave. from State 99 to E. Jensen Ave.	Fresno	Fresno	В

10/28/92 A23P-

Main St. from Central Ave. to

2.0-B6A Atlantic Ave.

23904		Federal Register / Vol. 80, No. 8	2 / Wednesd	lay, April 29, 2	015 / Notices	
		TABLE 18. – <u>California</u>	a – Designate	ed NRHM routes		
Desig- nation Date	Route Order	Route Description	City	County	Designation(s) (A,B, I,P)	FMCSA QA Comment
10/28/92	A20P- 2.0-B6	Oakland Army Base [US Navy Supply Center] from W. Grand Ave. [at Interstate 80] to Market St. [at Interstate 880] [From W. Grand Ave. via Interstate 80 to Maritime St. to Middle Harbor Rd. to 3rd St. to Market St. which connects to Interstate 880]	Oakland	Alameda	В	
10/28/92	A20P- 2.0-B6A	Hegenberger Rd. from Interstate 880 to Doolittle Dr./State 61	Oakland	Alameda	В	
10/28/92	A20P- 2.0-B6B	Dennison St. from Interstate 880 [Oakland] to Coast Guard Island [Alameda]		Alameda	В	
10/28/92	A20P- 2.0-B6C	Interstate 980 from Interstate 580 to Interstate 880	Oakland	Alameda	В	
10/28/92	A21P- 2.0-B6	Interstate 80 from Interstate 580 and W. Grand Ave	Oakland	Alameda	В	
10/28/92	A21P- 2.0-B6A	State 61 from Webster St. [Alameda] to Hegenberger Rd. [Oakland]		Alameda	В	
10/28/92	A21P- 2.0-B6C	Interstate 580 from Interstate 80 to Interstate 980	Oakland	Alameda	В	This route will be considered by the California Highway Patrol for updates in a future rulemaking.
04/16/92	A22P- 2.0-B6	Interstate 80 from Interstate 5 [MP 92 - Sacramento] to State 37 [MP 32 - Vallejo]			I	C
10/28/92	A22P- 2.0-B6	Interstate 80 from Nevada to Interstate 580 [north of Oakland]			В	
10/28/92	A22P- 2.0-B6A	Central Ave. from State 61/Webster St. to Main St.	Alameda	Alameda	В	
10/28/92	A22P- 2.0- B6A-1.0	Grand St. from Encinal Ave. to Buena Vista Ave.	Alameda	Alameda	В	

Alameda

Alameda

В

		TABLE 18. – <u>California</u>	a – Designated	NRHM routes		
Desig- nation Date	Route Order	Route Description	City	County	Designation(s) (A,B, I,P)	FMCSA QA Comment
10/28/92	A23P- 2.0-B6D	State 4 from 80 [Hercules] to State 89 [Markleeville]			В	
10/28/92	A23P- 2.0-B6E	Interstate 780 from Interstate 80 [Vallejo] to Interstate 680 [Benicia]		Solano	В	
10/28/92	A23P- 2.0-B6F	State 12 from Interstate 80 [MP 49 - Fairfield] to State 49 [San Andreas]		Solano	В	
10/28/92 (B) 04/16/92 (I)	A23P- 2.0-B6G	Interstate 505 from Interstate 5 [MP 552 - Zamora] to Interstate 80 [MP 61 - Vacaville]			B,I	
10/28/92	A23P- 2.0-B6H	CR E7/Pedrick Rd. from Interstate 80 [Dixon] to Interstate 5 [Woodland]			В	
10/28/92 (B) 04/16/92 (I)	A23P- 2.0-B6I	Interstate Business 80 from Interstate 80 [west of Sacramento] to US 50/State 99/Interstate Business 80 [east of Sacramento]	Sacramento	Sacramento	B,I	
10/28/92	A23P- 2.0-B6J	State 65 from State 70 [Olivehurst] to Interstate 80 [Roseville]			В	
10/28/92	A24P- 2.0-B6A	Atlantic Ave. from Main St. to Webster St./State 61	Alameda	Alameda	В	This route will be considered by the California Highway Patrol for updates in a future rulemaking.
10/28/92	A24P- 2.0-B6F- 1.0	State 113 from Interstate 80 [Dixon] to State 12 [Rio Vista]		Solano	В	
10/28/92	A24P- 2.0- B6H-1.0	State 16 from State 20 [Williams] to CR E7/County Road 98/Pedrick Rd. [Woodland]			В	
10/28/92 (B) 04/16/92 (I)	A24P- 2.0-B6I- 1.0	US 50 from US 50/State 99/Interstate Business 80 [east of Sacramento] to Prairie City Rd [Folsom]		Sacramento	B,I	
10/28/92	A24P- 2.0-B6I- 2.0	Interstate Business 80 from US 50/State 99 [east of Sacramento] to Interstate 80 [north of Sacramento]	Sacramento	Sacramento	В	

		TABLE 18. – <u>California</u>	a – Designated	NRHM routes		
Desig- nation Date	Route Order	Route Description	City	County	Designation(s) (A,B, I,P)	FMCSA QA Comment
11/16/94	A24P- 2.0-B6J- 1.0	Old Highway 65 / Lincoln Blvd from State 65 [Lincoln] to Riosa Rd. [Sheridan]	,	Placer	В	
10/28/92	A25P- 2.0-B6A	State 61 from Atlantic Ave. to Buena Vista Ave.	Alameda	Alameda	В	
10/28/92	A25P- 2.0-B6I- 1.0	US 50 from Prairie City Rd. [Folsom] to Nevada			В	
10/28/92	A25P- 2.0-B6I- 1.0-A	State 16 from US 50 [Sacramento] to State 49 [Plymouth]			В	
04/16/92	A25P- 2.0-B6I- 2.0-A	W. El Camino Ave. from Interstate 80 to El Centro Rd.	Sacramento	Sacramento	I	This route will be considered by the California Highway Patrol for updates in a future rulemaking.
11/16/94	A25P- 2.0-B6J- 1.0	Riosa Rd. from State 65 to Old Highway 65/Lincoln Blvd.	Sheridan	Placer	В	
10/28/92	A25P- 2.0-B6J- 1.0-A	State 193 from State 65 [Lincoln] to Interstate 80 [Newcastle]		Placer	В	
10/28/92	A26P- 2.0-B6A	Buena Vista Ave. from Webster St./State 61 to Park St.	Alameda	Alameda	В	This route will be considered by the California Highway Patrol for updates in a future rulemaking.
10/28/92	A27P- 2.0-B6A	23rd Ave. from Park St.[Alameda] to Interstate 880 [Oakland]		Alameda	В	

		TABLE 18. – <u>Californi</u>	a – Designated	NRHM routes		
Desig- nation Date	Route Order	Route Description	City	County	Designation(s) (A,B, I,P)	FMCSA QA Comment
10/28/92	A27P- 2.0- B6A-1.0	Sherman St. [San Francisco Bay] from Buena Vista Ave. to S.F. Bay [Inner Harbor]	Alameda		В	This route will be considered by the California Highway Patrol for update or removal in a future rulemaking.
10/28/92	A28P- 2.0-B6A	Park St. from Buena Vista Ave.[Alameda] to 23rd Ave.[Oakland]		Alameda	В	This route will be considered by the California Highway Patrol for updates in a future rulemaking.
10/28/92	В	Army St. [San Francisco Bay] from 3rd St. to Pier 80	San Francisco		В	This route will be considered by the California Highway Patrol for updates in a future rulemaking.
10/28/92	C1	6th St. [San Francisco Bay] from Channel St. to [southeast]	San Francisco		В	This route will be considered by the California Highway Patrol for removal in a future rulemaking.
10/28/92	C2	Channel St. from 4th St. to 6th St.	San Francisco		В	This route will be considered by the California Highway Patrol for removal in a future rulemaking.

	TABLE 18. – <u>California – Designated NRHM routes</u>							
Desig- nation Date	Route Order	Route Description	City	County	Designation(s) (A,B, I,P)	FMCSA QA Comment		
10/28/92	C3	4th St. [San Francisco Bay] from 3rd St. to Channel St.	San Francisco		В	This route will be considered by the California Highway Patrol for removal in a future rulemaking.		
10/28/92	D	Berry St. [San Francisco Bay] from 3rd St. to pier	San Francisco		В	This route will be considered by the California Highway Patrol for removal in a future rulemaking		

## TABLE 19. – State: Colorado

State Agency: CO State Patrol FMCSA: CO FMCSA Field Office

POC: Capt. Josh Downing FMCSA POC: CO Motor Carrier Division Administrator

Address: 15065 South Golden Rd. Address: 12300 West Dakota Ave., Suite 130

Golden, CO 80401 Lakewood, CO 80228

**Phone:** (303) 273-1900 **Phone:** (720) 963-3130

Fax: (303) 273-1911 Fax: (720) 963-3131
Web Address: www.colorado.gov/cs/Satellite/StatePatrol-

Main/CBON/1251592908196

## TABLE 20. – Colorado – Restricted HM routes

Desig- nation Date	Route Order	Route Description	City	Restriction(s) (0,1,2,3,4,5,6,7,8,9,i)
12/30/86	A	Interstate 70 from Interstate 25 [at Mile Post 274.039] to State 2 [at Mile Post 276.572]		7
12/30/86	В	Interstate 70 from Utah to US 40 [at Mile Post 261.63]		7

TABLE 21. – Colorado – Designated HRCQ/RAM routes

Desig- nation Date	Route Order	Route Description	City	Desig-nation(s) (A,B,I,P)
04/30/89	<b>A</b> 1	Interstate 25 from Wyoming to New Mexico		P
04/30/89	A2A	Interstate 225 from Interstate 70 to Interstate 25		P
04/30/89	A2B	Interstate 76 from Interstate 25 to Nebraska		P
04/30/08	A3A	Interstate 270 [Near Denver] from Interstate 25 to Interstate 70		P
4/30/89	A4A	Interstate 70 from Interstate 270 to Kansas		P

TABLE 22. – Colorado – Designated NRHM routes

Desig- nation Date	Route Order	Route Description	City	Designation(s) (A,B,I,P)
04/30/89	A1	Interstate 25 from Wyoming to New Mexico	1	A
04/30/89	A2A	US 160 from New Mexico to Interstate 25 [Business Route in Walsenburg South to Exit 49 on I-25]	1	A
04/30/89	A2B	State 10 from Interstate 25 [in Walsenburg] to US 50 [in La Junta]	1	A
04/30/89	A2C	State 47 from Interstate 25 to US 50 [State 96]	1	A
04/30/89	A2D	US 24 from State 91 [at Leadville] to Interstate 25 [in Colorado Springs]	1	A
04/01/14	A2E	State 470 from Interstate 70 to Interstate 25	1	A
04/30/89	A2F	Interstate 225 from Interstate 70 to Interstate 25	1	A
04/30/89	A2G	US 36 from Interstate 25 to State 157	1	A
04/30/89	A2H	US 34 from Interstate 25 to Interstate 76	1	A
04/30/89	A2I	State 14 from Interstate 25 to US 6 [in Sterling]	1	A

TABLE 22. – Colorado – Designated NRHM routes

Desig- nation Date	Route Order	Route Description	City Designation(s) (A,B,I,P)
04/30/89	A3A-1.0	State 17 from US 285 [near Mineral Hot Springs] to US 160 [near Alamosa]	A
04/30/89	A3A-2.0	US 285 from US 160 [in Alamosa] to New Mexico	A
04/30/89	A3A-3.0	US 285 from State 112 to US 160	A
04/30/89	A3A-4.0	State 112 from US 285 to US 160	A
04/30/89	A3A-5.0	US 550 from US 160 to New Mexico	A
04/30/89	A3A-6.0	US 491 from Utah to New Mexico	A
04/30/89	A3D	State 91 from Interstate 70 to US 24 [near Leadville]	A
04/01/14	A3E	Interstate 76 from Interstate 70 to Nebraska	A
04/30/89	A3G	State 157 from US 36 to State 119	A
04/30/89	A3I	US 6 from State 14 [(Main St.) in Sterling] to Nebraska	A
04/30/89	A3I-1.0	State 71 from Nebraska to State 14	A
04/30/89	A4A-3.0	US 285 from State 470 to State 112	A
04/30/89	A4A-6.0-A	State 141 from US 50 to US 491	A
04/30/89	A4E-1.0	Interstate 270 [Near Denver] from Interstate 70 to Interstate 76	A
04/30/89	A4E-2.0	US 85 from Wyoming to Interstate 76	A
04/30/89	A4G	State 119 from State 157 to State 52	A
04/30/89	A4I-1.0	US 138 from State 113 to US 6 [(Chestnut St.) in Sterling]	A
04/30/89	A5A-6.0-A1	US 50 from State 141 [north junction near Grand Junction] to Kansas	A

		<del></del>		
Desig- nation Date	Route Order	Route Description	City	Designation(s) (A,B,I,P)
04/30/89	A5E-1.0	Interstate 70 from Interstate 270 to Kansas	A	1
11/21/11	A5F-1.0-A	US 36 from Interstate 70 [in Byers] to Kansas	A	A
04/30/89	A5G	State 52 from State 119 to State 79	A	A
04/30/89	A5I-1.0	State 113 from Nebraska to US 138	A	A
04/30/89	A6A-6.0-A1	State 141 from Interstate 70 [(Business Loop) near Grand Junction] to US 50	A	A
04/30/89	A6A-6.0-A1A	State 115 from State 83 (also called Academy Blvd.) to US 50	A	A
04/30/89	A6A-6.0-A1B	State 71 from US 24 [in Limon (west junction)] to US 50 [near Rocky Ford]	A	A
04/30/89	A6A-6.0-A1C	US 287 from US 40 [in Kit Carson] to Oklahoma	A	1
04/30/89	A6G	State 79 from State 52 to Interstate 70 [at Bennett]	A	A
04/30/89	A7A-6.0-A1	Interstate 70 [business loop] from Interstate 70 [east of Grand Junction] to State 141	F	A
04/30/89	A7A-6.0-A1A	State 83 (also called Academy Blvd.) from US 24 to State 115	F	A
04/30/89	A7A-6.0-A1B	US 24 [Business Route] from US 24 [on the west side of Limon] to State 71 [west junction]	P	A
04/30/89	A7A-6.0-A1D-1.0	Maple St. [City of Lamar] from 2nd St. to US 50/287 L	amar /	<b>A</b>
04/30/89	A7A-6.0-A1D-2.0	US 40 from Interstate 70 [(Exit 363) in Limon] to Kansas	A	Λ
04/30/89	A8A-6.0-A1A	Interstate 70 from Utah to US 6 [at Silverthorne [Loveland Pass]	F	A
04/30/89	A8A-6.0-A1B	US 24 from State 83 (also called Academy Blvd.) to Interstate 70 [at West Limon (Exit 359)]	A	A

		<del></del>		
Desig- nation Date	Route Order	Route Description	City	Designation(s) (A,B,I,P)
04/30/89	A8A-6.0-A1D-1.0	2nd St. [City of Lamar] from US 50/385 to Maple St.	Lamar	A
04/30/89	A8A-6.0-A1D-2.0	US 24 [Business Route] from State 71 [east junction in Limon] to Interstate 70 (Exit 363)		A
04/30/89	A8A-6.0-A1D-2.0-A	US 385 from Interstate 76 [in Julesburg] to US 40 [in Cheyenne Wells]		A
04/30/89	A9A-6.0-A1A	US 6 [Loveland Pass] from Interstate 70 [just east of the Eisenhower/Johnson Tunnels] to [just west of the Eisenhower/Johnson Tunnels at Silverthorne]		A
04/30/89	A9A-6.0-A1A-1.0	State 139 from State 64 [in Rangely] to Interstate 70 [near Loma]		A
04/30/89	A9A-6.0-A1A-2.0	US 6 from State 13 [west of Rifle] to Interstate 70 [Exit 87]		A
04/30/89	A9A-6.0-A1A-3.0	State 9 from US 40 [in Kremmling] to Interstate 70 [in Silverthorne]		A
04/30/89	A9A-6.0-A1D-2.0	State 71 from State 14 to US 24 [in Limon (east junction)]"		A
04/30/89	A10A-6.0-A1A	Interstate 70 from US 6 [east of Loveland Pass] to Interstate 25		A
04/30/89	A10A-6.0-A1A-1.0-A	State 64 from US 40 [in Dinosaur] to State 13		A
04/30/89	A10A-6.0-A1A-2.0	State 13 from US 40 [west of Craig] to US 6 [west of Rifle]		A
04/30/89	A10A-6.0-A1D-2.0-A	US 34 from State 71 [west junction] to Nebraska		A
04/30/89	A11A-6.0-A1A-1.0-A1	US 40 from Utah to State 13 [west of Craig]		
04/30/89	A11A-6.0-A1A-2.0-A	1st St. [City of Craig] from State 13 [east] to State 394 [Craig City Limit]	Craig	A
04/30/89	A12A-6.0-A1A-1.0-A1	County 7 [Great Divide Rd.] from US 40 to City Limit [City of Craig (north)]		A

# TABLE 22. – Colorado – Designated NRHM routes

Desig- nation Date	Route Order	Route Description	City	Designation(s) (A,B,I,P)
04/30/89	A12A-6.0-A1A-2.0-A	1st. St. [Moffat County Rd. CG 2] from State 394 [Craig City Limit] to US 40 [Runs East from Route 394 to US 40.]	A	A
04/30/89	A13A-6.0-A1A-1.0-A1	County 7 [(Great Divide Rd.)] from City Limit [City of Craig (north)] to County 183 [in Moffat County]	A	Λ
04/30/89	A13A-6.0-A1A-2.0-A	US 40 from First St. [Moffat County Road CG 2] to Interstate 70 [east of Craig]	F	A
04/30/89	A14A-6.0-A1A-1.0-A1	County 183 [Moffat County] from County 7 (Great Divide Rd.) [Moffat County] to State 13	A	Λ
04/30/89	A14A-6.0-A1A-2.0-A1	State 14 from US 40 to State 125	A	A
04/30/89	A14A-6.0-A1A-2.0-A2	State 125 from Wyoming to US 40 [west of Granby]	A	A
04/30/89	A15A-6.0-A1A-1.0-A1	State 13 from Wyoming to Moffat County 183 [North of Craig]	F	A
04/30/89	A15A-6.0-A1A-2.0-A2	State 127 from Wyoming to State 125	A	A

# TABLE 23. – State: Connecticut

State Agency:	CT Dept. of Env. Protection Dave Sattler 79 Elm St.	FMCSA:	CT FMCSA Field Office
POC:		FMCSA POC:	CT Motor Carrier Division Administrator
Address:		Address:	628-2 Hebron Ave.,
Phone: Fax: Web Address:	Hartford, CT 06106 (860) 424-3289 (860) 424-4059 www.ct.gov/dep/site/default.asp	Phone: Fax:	Suite 302 Glastonbury, CT 06033 (860) 659-6700 (860) 659-6725

No designated or restricted routes as of 03/30/2015

Phone:

#### TABLE 24. - State: Delaware

State Agency: DE Emergency Mgmt. Agency FMCSA: DE FMCSA Field Office

POC: Kevin Kille FMCSA POC: DE Motor Carrier Division Administrator

Address: 165 Brick Stone Landing Rd. Address: J. Allen Frear Federal Building

Smyrna, DE 19977 300 South New St., Suite 1105

(302) 659-2237 Dover, DE 19904 (302) 659-6855 **Phone:** (302) 734-8173

 Fax:
 (302) 659-6855
 Phone:
 (302) 734-8173

 Web Address:
 dema.delaware.gov/
 Fax:
 (302) 734-5380

## TABLE 25. - Delaware - Designated HRCQ/RAM routes

	Desig- nation Date	Route Order	Route Description	Designation(s) (A,B,I,P)
(	8/09/00	<b>A</b> 1	Interstate 95 from Maryland to Interstate 495 [southwest of Wilmington]	P
(	08/09/00	A2	Interstate 495 from Interstate 95 [southwest of Wilmington] to Interstate 95 [northeast of Wilmington]	P
(	8/09/00	A2A	Interstate 295 from Interstate 95 [Southwest of Wilmington] to New Jersey	P
(	8/09/00	<b>A</b> 3	Interstate 95 from Interstate 495 [Northeast of Wilmington] to Pennsylvania	P

### TABLE 26. - State: District of Columbia

State Agency: DC Dept. of the Environment FMCSA: DC FMCSA Field Office

POC: Mary Begin FMCSA POC: DC Motor Carrier Division Administrator

Toxic Substances Division Address: 1990 K Street, NW, Suite 510

Address: 1200 First Street, NE Washington, DC 20006

Washington, DC 20002 Phone: (202) 219-3576
Phone: (202) 481-3838 Fax: (202) 219-3546

Web Address: green.dc.gov

#### TABLE 27. – District of Columbia – Restricted HM routes

Desig- nation Date	Route Order	Route Description	Restriction(s) (0,1,2,3,4,5,6,7,8,9, i)
03/08/95	A	9th St. Expressway Tunnel from North Portal [at Madison Dr.] to South Portal [south of Independence Ave.]	0
03/08/95	В	Interstate 395 Tunnel from South Portal [south of Independence Ave.] to the most northerly portal [at K St.]	0

	TABLE 28. – District of Columbia – Designated NRHM routes				
Desig- nation Date	Route Order	Route Description	Designation(s) (A,B,I,P)	FMCSA QA Comment	
03/08/95	A1	Interstate 395 from Virginia to Interstate 695 [vicinity of 2nd and E St., S.W.]	A		
03/08/95	<b>A</b> 2	Interstate 695 from Interstate 295 [vicinity of 11th and L St., S.E.] to Interstate 395 [vicinity of 2nd and E St., S.W.]	A		
03/08/95	A3	Interstate 295 from Maryland to Interstate 695 [vicinity of 11th and L St., S.E.]	A	According to Google maps, "Anacostia Freeway" is another name for "Interstate 295."	
				Should both names be included in the route description?	
03/08/95	A3	Anacostia Fwy from Interstate 295 [11th St. Bridge] to E. Capitol St.	A	According to Google maps, "Anacostia Freeway" is also called "Interstate 295." This route segment appears to be included in the larger route (see Route Order A3).	
				Should this duplicative route be removed?	
03/08/95	В	Kenilworth Ave., N.E. from E. Capitol St. to Maryland	A	According to Google maps, "DC 295" IS another name for "Kenilworth Ave., N.E."	
				Should both names be included in the route description?	

### TABLE 29. – State: Florida

State Agency: FL Dept. of Highway Safety & Motor Vehicles FMCSA: FL FMCSA Field Office

POC: Artez Lester FMCSA POC: FL Motor Carrier Division Administrator

Address: 2400 Apalachee Pkwy. Address: 545 John Knox Rd., Room 102

Tallahassee, FL 32399 Tallahassee, FL 32303

**Phone:** (850) 617-2287 **Phone:** (850) 942-9338 **For:** (850) 942-9388

Fax: Fax: (850) 942-9680
Web Address: www.flhsmv.gov

### TABLE 30. – Florida – Restricted HM routes

Desig- nation Date	Route Order	Route Description	City	Restriction(s) (1,2,3,4,5,6,7,8,9,i)
02/14/95	A	Tampa central business area [Bounded on the east by Ybor Channel, on the west by the Hillsborough River, and on the north by a line running along Scott Street east to Orange Ave., south to Cass St., east to the Seaboard Cost Line Railroad, northeast to Adamo Drive, and on the south by Garrison Channel.  * State-maintained highways other than Florida Ave. and Kennedy Blvd. are exceptions to this restriction *]		0
02/14/95	B1	Kennedy Blvd. [Tampa] from Crosstown Expressway to Hillsborough River [Use Crosstown Expressway to Hyde Park Ave. and Davis Island Exit No. 5 to all points west.]	Tampa	0
02/14/95	B2A	Florida Ave. [Tampa] from Crosstown Expressway to Scott Street [Use Crosstown Expressway to 22nd St. North, thence north along 22nd Street to Interstate 4 to either Interstate 275 or points east.]	Tampa	0

#### TABLE 31. - State: Georgia

State Agency: GA Dept. of Public Safety

**POC:** Cpt. Bruce Bugg

Motor Carrier Compliance Div.

Address: 320 Chester Ave., SE

Atlanta, GA 30316

**Phone:** (404) 463-3880 **Fax:** (770) 357-8867

Web Address: dps.georgia.gov/

Route

Order

Desig-

nation

Date

FMCSA: GA FMCSA Field Office

FMCSA POC: GA Motor Carrier Division Administrator

Address: Two Crown Center

1745 Phoenix Blvd., Suite 380

0

Atlanta, GA 30349

**Phone:** (678) 284-5130 **Fax:** (678) 284-5146

Table 32. – Georgia – Restricted HM routes

Route Description Restriction(s) (0,1,2,3,4,5,6, 7,8,9,i)

03/14/95 A Georgia Highway 400 between its origin at I-85 and Exit 2 (Lenox Road / Buckhead

Loop), due to a tunnel underneath an office building. The restriction applies to

hazardous materials that require placarding.

TABLE 33. - State: Hawaii

State Agency: No Agency Designated FMCSA: HI FMCSA Field Office

POC: HI Motor Carrier Division Administrator

Address: Address: 300 Ala Moana Blvd.

**Phone:** Room 3-239 **Fax:** Box 50226

Honolulu, HI 96850

**Phone:** (808) 541-2790 **Fax:** (808) 541-2702

No designated or restricted routes as of 03/30/2015

**Phone:** 

### TABLE 34. - State: Idaho

State Agency: ID State Police FMCSA: ID FMCSA Field Office

POC: Cpt. Bill Reese FMCSA POC: ID Motor Carrier Division Administrator

Address: P.O. Box 700 Address: 3200 N. Lakcharbor Lanc

700 S. Stratford Dr. Suite 161 Meridian, ID 83680 Boise, ID

Boise, ID 83703 **Phone:** (208) 334-1842 **Fax:** (208) 334-1046

Fax: (208) 884-7192 Fax: Web Address: www.isp.idaho.gov/cvs/index.html

(208) 884-7220

### TABLE 35. - <u>Idaho - Designated NRHM routes</u>

Desig- nation Date	Route Order	Route Description	City	County	Designation(s) (A,B,I,P)
01/01/85	A	US 95 [northbound] from Oregon to Missile Base Road [US Ecology waste site] Northbound hazardous waste transporters are directed to turn right from US 95 onto Sommer Camp Rd. (STC-3710) to its junction with State 78. Turn right on SH78 to its junction with Missile Base Rd. and follow to the US Ecology waste site.	Mountain Home	Elmore	A
01/01/85	В	Interstate 84 from Exit 99 to Missile Base Rd. [US Ecology waste site]  Transporters are to exit at Exit 99 onto I-84 Business Loop (AKA Old Oregon Trail Road & Bennett Road) to its intersection with old US 30 (You will follow I-84B the entire time and go over an overpass. The road names will change). Turn Right and follow Old US 30 and go approximately 3/4 mile to Hamilton Rd. Turn right and follow Hamilton for 3 miles and turn south onto State 51 until its junction with State 78. Turn right on SH78 and continue to Grandview. The US Ecology Waste site is approximately 10.5 miles past Grandview. Exit State 78 onto Missile Base Rd. and follow to US Ecology waste site.	Mountain Home	Elmore	A

#### TABLE 36. - State: Idaho

State Agency: Fort Hall Reservation FMCSA: ID FMCSA Field Office

POC: Dept. of Public Safety
Address: P.O. Box 306

FMCSA POC: ID Motor Carrier Division Administrator
3200 N. Lakeharbor Lane, Suite 161

Fort Hall, ID 83203 Boise, ID 83703

Web Address: www.shoshonebannocktribes.com

### TABLE 37. – <u>Idaho – Designated NRHM routes</u>

Desig- nation Date	Route Order	Route Description	Designation(s) (A,B,I,P)
01/12/95	С	Interstate 15 [within the Fort Hall Reservation] [Designation by Shoshone-Bannock Tribes. Only valid within Fort Hall Reservation.]	A

#### Table 38. - State: Illinois

State Agency: IL DOT FMCSA: IL FMCSA Field Office

**POC:** Tom Wise FMCSA POC: IL Motor Carrier Division Administrator

Division of Traffic Safety

Address: 3250 Executive Park Dr.

Address: 1340 North 9<sup>th</sup> St. Springfield, IL 62703

P.O. Box 19212 Phone: (217) 492-4608 Springfield, IL 62794-9212 Fax: (217) 492-4986

 Phone:
 (217) 785-1181

 Fax:
 (217) 782-9159

 Web Address:
 www.dot.state.il.us

#### TABLE 39. – <u>Illinois – Designated NRHM routes</u>

Desig- nation Date	Route Order	Route Description	City	County	Designation(s) (A,B,I,P)
02/10/86	<b>A</b> 1	W. State St. from Meridian Rd. to Kilburn Ave. [Primary	Rockford	Winnebago	A

Rockford Hazmat route as per City ordinance 1986-18-0 which amended Chapter 11 with Article VII, Division I,

Hazardous Materials Routing.]

		TABLE 39. – <u>Illinois – Designated NRHI</u>	M routes		
Desig- nation Date	Route Order	Route Description	City	County	Designation(s) (A,B,I,P)
02/10/86	A2A	Springfield - Riverside St. from W. State St. to Interstate 90 [Primary Rockford Hazmat route as per City ordinance 1986-18-0 which amended Chapter 11 with Article VII, Division I, Hazardous Materials Routing.]	Rockford	Winnebago	A
02/10/86	A2B	S. Pierpont from W. State St. to Montague Rd. [Primary Rockford Hazmat route as per City ordinance 1986-18-0 which amended Chapter 11 with Article VII, Division I, Hazardous Materials Routing.]	Rockford	Winnebago	A
02/10/86	A2C	Kilburn Ave. from Auburn St. to W. State St. [Primary Rockford Hazmat route as per City ordinance 1986-18-0 which amended Chapter 11 with Article VII, Division I, Hazardous Materials Routing.]	Rockford	Winnebago	A
02/10/86	A2D	US 20 [Business Route throughout the City of Rockford] [Primary Rockford Hazmat route as per City ordinance 1986-18-0 which amended Chapter 11 with Article VII, Division I, Hazardous Materials Routing.]	Rockford	Winnebago	A
02/10/86	A3A- 1.0	Auburn St. from Springfield St. to Rock River [Primary Rockford Hazmat route as per City ordinance 1986-18-0 which amended Chapter 11 with Article VII, Division I, Hazardous Materials Routing.]	Rockford	Winnebago	A
02/10/86	A3A- 2.0	IL 251 [throughout the City of Rockford] [Primary Rockford Hazmat route as per City ordinance 1986-18-0 which amended Chapter 11 with Article VII, Division I, Hazardous Materials Routing.]	Rockford	Winnebago	A
02/10/86	A3A- 3.0	Forest Hills Rd. from N. Second St. to Riverside Blvd. [Primary Rockford Hazmat route as per City ordinance 1986-18-0 which amended Chapter 11 with Article VII, Division I, Hazardous Materials Routing.]	Rockford	Winnebago	A
02/10/86	<b>A3A</b> -4.0	Alpine Rd. from Bypass 20 to Riverside Blvd. [There is a section of Alpine Rd. that is an unmarked state highway but it is on the NHS so it should be OK - Primary Rockford Hazmat route as per City ordinance 1986-18-0 which amended Chapter 11 with Article VII, Division I, Hazardous Materials Routing.]	Rockford	Winnebago	A

		TABLE 39. – <u>Illinois – Designated NRH</u>	M routes		
Desig- nation Date	Route Order	Route Description	City	County	Designation(s) (A,B,I,P)
02/10/86	A3A- 5.0	Mulford Rd. from Sandy Hollow Rd. to Riverside Blvd. [Primary Rockford Hazmat route as per City ordinance 1986-18-0 which amended Chapter 11 with Article VII, Division I, Hazardous Materials Routing.]	Rockford	Winnebago	A
02/10/86	A3B	Montague Rd. from S. Pierpont to Bypass 20 [Primary Rockford Hazmat route as per City ordinance 1986-18-0 which amended Chapter 11 with Article VII, Division I, Hazardous Materials Routing.]	Rockford	Winnebago	A
02/10/86	A3B- 1.0	Preston St. from Tay to S. Pierpont [Primary Rockford Hazmat route as per City ordinance 1986-18-0 which amended Chapter 11 with Article VII, Division I, Hazardous Materials Routing.]	Rockford	Winnebago	A
02/10/86	A3C- 1.0	Whitman St. from N. Second St. to Kilburn Ave. [Primary Rockford Hazmat route as per City ordinance 1986-18-0 which amended Chapter 11 with Article VII, Division I, Hazardous Materials Routing.]	Rockford	Winnebago	A
02/10/86	A3D	First Ave. from Kishwaukee St. to Longwood [Primary Rockford Hazmat route as per City ordinance 1986-18-0 which amended Chapter 11 with Routing.]	Rockford	Winnebago	A
02/10/86	A4A- 1.0-A	N. Main St. from Riverside Blvd. to Auburn St. [Primary Rockford Hazmat route as per City ordinance 1986-18-0 which amended Chapter 11 with Article VII, Division I, Hazardous Materials Routing.]	Rockford	Winnebago	A
02/10/86	A4A- 2.0-A	College Ave. from Rock River to Kishwaukee St. [Primary Rockford Hazmat route as per City ordinance 1986-18-0 which amended Chapter 11 with Article VII, Division I, Hazardous Materials Routing.]	Rockford	Winnebago	A
02/10/86	A4A- 2.0-B	Fifteenth Ave. from S. Main St. to Kishwaukee St. [Primary Rockford Hazmat route as per City ordinance 1986-18-0 which amended Chapter 11 with Article VII, Division I, Hazardous Materials Routing.]	Rockford	Winnebago	A
02/10/86	A4A- 2.0-C	Blackhawk Park from Magnolia St. to Kishwaukee St. [Primary Rockford Hazmat route as per City ordinance 1986-18-0 which amended Chapter 11 with Article VII, Division I, Hazardous Materials Routing.]	Rockford	Winnebago	A

	TABLE 39. – <u>Illinois – Designated NRHM routes</u>					
Desig- nation Date	Route Order	Route Description	City	County	Designation(s) (A,B,I,P)	
02/10/86	A4A- 2.0-D	Kishwaukee St. from Harrison Ave. to Airport Drive including bypass 20 [Primary Rockford Hazmat route as per City ordinance 1986-18-0 which amended Chapter 11 with Article VII, Division I, Hazardous Materials Routing.]	Rockford	Winnebago	A	
02/10/86	<b>A4A-</b> 5.0	Sandy Hollow Rd. from Kishwaukee St. to Mulford Rd. [Primary Rockford Hazmat route as per City ordinance 1986-18-0 which amended Chapter 11 with Article VII, Division I, Hazardous Materials Routing.]	Rockford	Winnebago	A	
02/10/86	<b>A4B-</b> 1.0	Tay from Ccdar St. to Preston St. [Primary Rockford Hazmat route as per City ordinance 1986-18-0 which amended Chapter 11 with Article VII, Division I, Hazardous Materials Routing.]	Rockford	Winnebago	A	
02/10/86	A4B- 1.0-A	Central Ave. from Auburn Street to Riverside Blvd. [Primary Rockford Hazmat route as per City ordinance 1986-18-0 which amended Chapter 11 with Article VII, Division I, Hazardous Materials Routing.]	Rockford	Winnebago	A	
02/10/86	<b>A4D-</b> 1.0	Charles St. from East State Street to Alpine Rd. [Primary Rockford Hazmat route as per City ordinance 1986-18-0 which amended Chapter 11 with Article VII, Division I, Hazardous Materials Routing.]	Rockford	Winnebago	A	
02/10/86	A5A- 2.0-A	Morgan St. from S. Main St. to Rock River [Primary Rockford Hazmat route as per City ordinance 1986-18-0 which amended Chapter 11 with Article VII, Division I, Hazardous Materials Routing.]	Rockford	Winnebago	A	
02/10/86	A5A- 2.0-B1	Seminary St. from Harrison Ave. Fifteenth Ave. [Primary Rockford Hazmat route as per City ordinance 1986-18-0 which amended Chapter 11, with Article VII, Division 1, Hazardous Materials Routing."	Rockford	Winnebago	A	
02/10/86	A5A- 5.0-A	20th St. from Sandy Hollow Rd. to 23rd Ave. underpass [Primary Rockford Hazmat route as per City ordinance 1986-18-0 which amended Chapter 11 with Article VII, Division I, Hazardous Materials Routing.]	Rockford	Winnebago	A	

	TABLE 39. – <u>Illinois – Designated NRHM routes</u>					
Desig- nation Date	Route Order	Route Description	City	County	Designation(s) (A,B,I,P)	
02/10/86	A5B- 1.0	Cedar St. from S. Main St. to Tay [Primary Rockford Hazmat route as per City ordinance 1986-18-0 which amended Chapter 11 with Article VII, Division I, Hazardous Materials Routing.]	Rockford	Winnebago	A	
02/10/86	A5D- 1.0-A	E. State St. from Second St. to Interstate 90 [Primary Rockford Hazmat route as per City ordinance 1986-18-0 which amended Chapter 11 with Article VII, Division I, Hazardous Materials Routing.]	Rockford	Winnebago	A	
02/10/86	A6A- 2.0-A	S. Main St. from Morgan St. to Bypass 20 [Primary Rockford Hazmat route as per City ordinance 1986-18-0 which amended Chapter 11 with Article VII, Division I, Hazardous Materials Routing.]	Rockford	Winnebago	A	
02/10/86	A6A- 5.0-A	23rd Ave. from 11th St. to 20th St. [Primary Rockford Hazmat route as per City ordinance 1986-18-0 which amended Chapter 11 with Article VII, Division I, Hazardous Materials Routing.]	Rockford	Winnebago	A	
02/10/86	A7A- 2.0-A1	Harrison Ave. from S. Main St. to Mulford Rd. [Primary Rockford Hazmat route as per City ordinance 1986-18-0 which amended Chapter 11 with Article VII, Division I, Hazardous Materials Routing.]	Rockford	Winnebago	A	

### TABLE 40. – State: Indiana

State Agency: IN DOT

POC: Commissioner Curtis A. Wiley

Address: IN Gov. Center North

100 N. Senate Ave., Room N755

Indianapolis, IN 46204-2249

(317) 232-5526

**Phone:** (317) 232-0238 Fax: Web Address: www.in.gov/indot FMCSA: IN FMCSA Field Office

**FMCSA POC:** IN Motor Carrier Division Administrator

Address: 575 N. Pennsylvania St., Room 261

Indianapolis, IN 46204

Phone: (317) 226-7474

(317) 226-5657 Fax:

### TABLE 41. – <u>Indiana – Restricted HM routes</u>

Desig- nation Date	Route Order	Route Description	City	Restriction(s) (0,1,2,3,4,5,6,7,8,9,i)
06/19/89	<b>A</b> 1	Interstate 70 [within Indianapolis I-465 beltway]	Indianapolis	0
06/19/89	A2A	Interstate 65 [within Indianapolis I-465 beltway]	Indianapolis	0

#### TABLE 42. – <u>Indiana – Designated NRHM routes</u>

Desig- nation Date	Route Order	Route Description	City	Designation(s) (A,B,I,P)
06/19/89	A	Interstate 465 [around the city of Indianapolis]	Indianapolis	A

#### TABLE 43. - State: Iowa

State Agency: IA DOT, Motor Vehicle Enforcement FMCSA: IA FMCSA Field Office

POC: Maj. Lance Evans FMCSA POC: IA Motor Carrier Division Administrator

Address: 6310 SE Convenience Blvd. Address: 105 6th St. Ankeny, IA 50021 Ames, IA 5

Ames, IA 50010

Web Address: www.iowadot.gov

### TABLE 44. – <u>Iowa – Designated HRCQ/RAM routes</u>

Desig- nation Date	Route Order	Route Description	Designation(s) (A,B,I,P)
07/18/88	A1	Interstate 680 from Nebraska to Interstate 80 [Use I-680 and I-80 in lieu of I-29 in the Council Bluffs area when heading north/south per 49 CFR 397.103(b). Use I-680 in lieu of I-80 in the Council Bluffs area when heading east/west per IA-NE coordination.]	P
07/18/88	A2A	Interstate 29 from Missouri to Interstate 80 [I-80 and I-680 are used in lieu of I-29 in the Council Bluffs area when heading North/South per 49 CFR 397.103(b)]	P
07/18/88	A2B	Interstate 80 from Interstate 29 to Illinois [Use I-280 or I-80 in the Quad cities. Use I-80 in lieu of I-235 in the Des Moines area. Use I-680 in lieu of I-80 in the Council Bluffs area per IA-NE coordination when heading east/west. Use I-80 and I-680 in the Council Bluffs area in lieu of I-29 when heading north/south]	P
07/18/88	A3B-1.0	Interstate 680 from Interstate 80 to Interstate 29 [Used in lieu of I-29 in the Council Bluffs area per 49 CFR 397.103(b)]	P
07/18/88	A3B-2.0	Interstate 35 from Minnesota to Missouri [Stay on I-35/I-80 in lieu of I-235 in the Des Moines area per 49 CFR 397.103(b)]	P
07/18/88	A3B-3.0	Interstate 280 from Interstate 80 to Illinois [Use I-280 or I-80 in Quad cities area.]	P
07/18/88	A4B-1.0	Interstate 29 from Nebraska to Interstate 680 [I-80 and I-680 are used in lieu of I-29 in the Council Bluffs area when heading North/South per 49 CFR 397.103(b)]	Р

#### TABLE 45. - State: Kansas

State Agency: KS Div. of Emergency Mgmt.

**POC:** Harry Heintzelman

Technological Hazards Section

Address: 2800 SW Topeka Blvd.

Topeka, KS 66611

**Phone:** (785) 274-1408

Fax: (785) 274-1426

Web Address: www.kansastag.gov/kdem

\_\_\_\_

FMCSA: KS FMCSA Field Office

FMCSA POC: KS Motor Carrier Division Administrator

Address: 1303 SW First American Place, Suite 200

Topeka, KS 66604

**Phone:** (785) 271-1260

**Fax:** (877) 547-0378

No designated or restricted routes as of 03/30/2015

### TABLE 46. – State: Kentucky

State Agency: KY Transportation Cabinet FMCSA: KY FMCSA Field Office

POC: Brian Bevin FMCSA POC: KY Motor Carrier Division Administrator

Address: 200 Mero St. Address: 330 West Broadway, Room 124

Frankfort, KY 40601

**Phone:** (502) 564-9900 x. 4136 **Phone:** (502) 223-6779 **Fax:** (502) 564-4138 **Fax:** (502) 223-6767

Web Address: transportation.ky.gov/Pages/default.aspx

Frankfort, KY 40601

#### TABLE 47. – Kentucky – Restricted HM routes

Desig- nation Date	Route Order	Route Description		Restriction(s) (0,1,2,3,4,5,6,7,8,9,i)
07/15/13	A	Interstate 75 from Interstate 275 to Ohio.	0	

#### TABLE 48. – Kentucky – Designated NRHM routes

Desig- nation Date	Route Order	Route Description	Designation(s) (A,B,I,P)
07/15/13	3 A	Interstate 275 from Interstate 75 to Ohio.	A

### TABLE 49. - State: Louisiana

**State Agency:** LA State Police POC: Sgt. Brad Yates

Transportation and

**Environmental Safety** 

Section

P.O. Box 66614

Baton Rouge, LA 70896

**Phone:** (225) 925-6113 Fax:

Web Address:

Address:

(225) 925-4048 www.lsp.org/tess.html FMCSA:

LA FMCSA Field Office **FMCSA POC:** LA Motor Carrier Division Administrator

5304 Flanders Drive,

Suite A Address:

Baton Rouge, LA 70808

(225) 757-7640

Phone: (225) 757-7636

Fax:

### TABLE 50. – <u>Louisiana – Restricted HM routes</u>

Desig- nation Date	Route Order	Route Description	Restriction(s) (0,1,2,3,4,5,6,7,8,9,i)
03/01/95	A	Tunnel Boulevard Tunnel [in Terrebonne Parish (Houma)]	0
03/01/95	В	Harvey Tunnel [of Jefferson Parish on US90-B]	0
03/01/95	C	State 73 [In Ascension Parish] from Interstate 10 to State 74 and within 300 yards or less of any building used as a public or private elementary or secondary school except for carriers making local deliveries on this portion of State 73 [R.S. 32:1521 Motor Vehicles - Traffic Regulations]	0
08/01/99	D	No carrier shall transport hazardous materials on any route in Caddo or Bossier Parish within three hundred yards or less of any building used as a public or private elementary or secondary school, except for (1) carriers making local pickups or deliveries, (2) carriers using the route to reach a local pickup or delivery point, (3) carriers traveling to or from their terminal facilities, (4) carriers using the route to reach maintenance or service facilities within the boundaries of the parishes, or (5) on prescribed routes.  [R.S. 32:1521.E and F Motor Vehicles -Traffic Regulations]	0
		See <a href="http://legis.la.gov/lss/lss.asp?doc=88111">http://legis.la.gov/lss/lss.asp?doc=88111</a>	
08/01/99	E	US 171 from State 3132 to US 80 [R.S. 32:1521 Motor Vehicles - Traffic Regulations]	0
08/01/99	F	State 1 from State 526 to Interstate 220 [R.S. 32:1521 Motor Vehicles - Traffic Regulations]	0
08/01/99	G	US 71 from Interstate 220 to Interstate 20 [R.S. 32:1521 Motor Vehicles - Traffic Regulations]	0

	TABLE 51. – Louisiana – Designated NRHM routes					
Desig- nation Date	Route Order	Route Description	Designation(s) (A,B,I,P)			
08/01/99	A1	US 79 from Texas to Interstate 20 [R.S. 32:1521 Caddo-Bossier designated route]	A			
08/01/99	A2A	US 80 from Texas to City of Greenwood [R.S. 32:1521 Caddo-Bossier designated route]	A			
08/01/99	A2B	Interstate 20 from Texas to Caddo-Bossier [parish boundary] [R.S. 32:1521 Caddo-Bossier designated route]	A			
08/01/99	A3B	Interstate 20 from Bossier-Caddo [parish boundary] to Bossier-Webster [parish boundary] [R.S. 32:1521 Caddo-Bossier designated route]	A			
08/01/99	A3B-1.0	State 526 [R.S. 32:1521 Caddo-Bossier designated route]	A			
08/01/99	A3B-2.0	Interstate 220 from Bossier-Caddo [parish boundary] to Interstate 20 [R.S. 32:1521 Caddo-Bossier designated route]	A			
08/01/99	A3B-3.0	State 3132 [R.S. 32:1521 Caddo-Bossier designated route]	A			
08/01/99	A3B-4.0	Interstate 49 from Caddo-DeSoto [parish boundary] to Interstate 20 [R.S. 32:1521 Caddo-Bossier designated route]	A			
08/01/99	A4B-1.0	State 3 [Benton Road] from Arkansas to Interstate 20 [R.S. 32:1521 Caddo-Bossier designated route]	A			
08/01/99	A4B-1.0-A	State 1 from Caddo-Red River [parish boundary] to State 526 to State 3132 [R.S. 32:1521 Caddo-Bossier designated route]	A			
08/01/99	A4B-2.0	US 71 from Bossier-Red River [parish boundary] to Interstate 20 [R.S. 32:1521 Caddo-Bossier designated route]	A			
08/01/99	A4B-2.0-A	State 1 from Interstate 220 to Arkansas [R.S. 32:1521 Caddo-Bossier designated route]	A			
08/01/99	A4B-3.0-A	State 511 [Jimmie Davis Highway] from US 71 to State 3132 [R.S. 32:1521 Caddo-Bossier designated route]	A			
08/01/99	A4B-3.0-B	US 171 from Caddo-DeSoto [parish boundary] to State 3132 [R.S. 32:1521 Caddo-Bossier designated route]	A			

Α

Α

TABLE 51. – <u>Louisiana – Designated NRHM routes</u>				
Desig- nation Date	Route Order	Route Description	Designation(s) (A,B,I,P)	
08/01/99	A5B-2.0-A	State 3 from Arkansas to State 3105 [Airline Drive] to US 71 [R.S. 32:1521 Caddo-Bossier designated route	A	
08/01/99	A5B-2.0-A1	US 71 from Interstate 220 to Arkansas [R.S. 32:1521 Caddo-Bossier designated route]	A	

### TABLE 52. - State: Maine

State Agency:	ME State Police	FMCSA:	ME FMCSA Field Office

POC: Shawn Currie **FMCSA POC:** ME Motor Carrier Division Administrator

Department of Public Safety Edmund S. Muskie Federal Bldg. Address: Address:

20 State House Station 40 Western Ave., Room 411

Augusta, ME 04330 Augusta, ME 04330 (207) 622-8358 Phone:

**Phone:** (207) 624-8938 Fax: (207) 287-5247 (207) 622-8477 Fax:

Web Address: www.maine.gov/dps/msp/

boundary]

08/01/99 A5B-2.0-A2 State 2 from State 1 to Caddo-Bossier [parish boundary]

[R.S. 32:1521 Caddo-Bossier designated route]

08/01/99 A6B-2.0-A2 State 2 from Caddo-Bossier [parish boundary] to Bossier-Webster [parish

[R.S. 32:1521 Caddo-Bossier designated route]

No designated or restricted routes as of 03/30/2015

#### TABLE 53. - State: Maryland

**State Agency:** MD Trans. Authority Police FMCSA: MD FMCSA Field Office

1st Sgt. Joel Layfield MD Motor Carrier Division Administrator POC: **FMCSA POC:** Address:

2301 South Clinton Street City Crescent Building

Baltimore, MD 21224 10 S. Howard Street, Suite 2710 Address: Phone:

(410) 575-6955 Baltimore, MD 21201

(410) 537-1376 Fax: Phone: (410) 962-2889 www.mdta.maryland.gov/ (410) 962-3916 Web Address: Fax:

Police/policeMain.html

State agency is responsible for all HM routes listed in Table 55 and Table 56, except for "J.F.K. Memorial Highway [I-95]" and "Interstate 495".

#### TABLE 54. - State: Maryland

MD State Highway Admin. FMCSA: MD FMCSA Field Office State Agency:

POC: David Czorapinski **FMCSA POC:** MD Motor Carrier Division Administrator

Address: Motor Carrier Division City Crescent Building Address:

7491 Connelley Dr. 10 S. Howard Street,

**Suite 2710** Hanover, MD 21076

Phone: Baltimore, MD 21201 (410) 582-5734 Fax: (410) 787-2863 Phone: (410) 962-2889 Web Address: sha.md.gov/Home.aspx Fax: (410) 962-3916

State agency is only responsible for the following HM routes listed in Table 55 and Table 56:

"J.F.K. Memorial Highway [I-95]" and "Interstate 495".

TABLE 55. - Maryland - Restricted HM routes

Desig- nation Date	Route Order	Route Description	Restriction(s) (0,1,2,3,4,5,6,7,8,9,i)
01/25/80	A	Harry W. Nice Memorial Bridge [US Route 301] [For specific exemptions to these restrictions, see Title 11 of the Code of MD Regulations, Transportation of Hazardous Materials (11.07.01.05)]	1,7
01/25/80	В	William Preston Lane, Jr. Memorial (Bay) Bridge [US 50/301] [For specific exemptions to these restrictions, see Title 11 of the Code of MD Regulations, Transportation of Hazardous Materials (11.07.01.05)]	1,7
01/25/80	C	Francis Scott Key Bridge [State 695] [For specific exemptions to these restrictions, see Title 11 of the Code of MD Regulations, Transportation of Hazardous Materials (11.07.01.05)]	1,7

A

TABLE 55. – Maryland – Restricted HM routes						
Desig- nation Date	Route Order	Route Description	Restriction(s) (0,1,2,3,4,5,6,7,8,9,i)			
01/25/80	D	Baltimore Harbor Tunnel [I-895] [For specific exemptions to this restriction, see Title 11 of the Code of MD Regulations, Transportation of Hazardous Materials (11.07.01.04)]	0			
01/25/80	E	Fort McHenry Tunnel [I-95] [For specific exemptions to this restriction, see Title 11 of the Code of MD Regulations, Transportation of Hazardous Materials (11.07.01.04)]	0			
01/25/80	F	J.F.K. Memorial Highway [I-95]	1,7			
01/25/80	G	Thomas J. Hatem Memorial Bridge [US Route 40] [For specific exemptions to these restrictions, see Title 11 of the Code of MD Regulations, Transportation of Hazardous Materials (11.07.01.05)]	1,7			
		TABLE 56. – Maryland – Designated NRHM routes				
Desig- nation Date	Route Order	Route Description	Designation(s) (A,B,I,P)			

[NOTE: Restricts all vehicles carrying hazardous materials to right two lanes.]

08/16/95 A

Interstate 495

23932		Federal Register/Vol. 80, No.	7. – State: Massachusetts	20, 2010, 1101100	
State Agency: POC: Address: Phone: Fax: Web Address:		Eileen Fenton 3150 Ten Park Plaza Boston, MA 02116 (617) 973-7760  FMCSA POC: MA Motor Ca 50 Mall Road Burlington, M (781) 425-32		MA FMCSA Field MA Motor Carrier 50 Mall Road, Suit Burlington, MA 01	Division Administrator te 212
				(781) 425-3210 (781) 425-3225	-3210
Desig- nation	Route Order		eachussets – Restricted HM	routes City	Restriction(s) (0,1,2,3,4,5,6,7,8,9,i)
Date 06/13/12	A	City of Boston [City Streets in Down [Use of City Streets in the Downtow of ALL NRHM in the City of Bosto 8:00 p.m. where there is neither a popoint) within the City. For local deli Streets in the Downtown Area for the STRICTLY PROHIBITED during to 4:00 p.m. to 6:00 p.m. daily, except	on Area for the through transin is prohibited between 6:00 pint of origin nor destination veries within Boston, use on the transportation of NRHM the hours of 7:00 a.m. to 9:00.	0 a.m. and n (delivery f City is further 0 a.m. and	0

Downtown Area is defined as the area bounded by and including Massachusetts Avenue at the Mass. Ave. Entrance Ramp to the Southeast Expressway, the Southeast Expressway to the Kneeland Street Ramp, along Kneeland Street to Atlantic Avenue then along a line following the waterfront to the Charles River, along the Charles River to Massachusetts Avenue and along Massachusetts Avenue to the Mass. Ave Entrance Ramp to the Southeast Expressway all as shown on the map attached and incorporated as Exhibit A to the City of Boston's Regulations Controlling the Transportation of Hazardous Materials, issued December 15, 1980.

holidays. When city streets are to be used for local deliveries, the transporter must use Major Thoroughfares to a point as close as possible

to the destination and comply with 49 CFR 397.67.]

12/01/95	В	Interstate 90 from Logan Airport to Massachusetts Avenue	Boston	O
11/13/94	C	Interstate 93 [Thomas P. O'Neill Tunnel] from Exit 26 [Leverett Connector] to Kneeland Street	Boston	0
11/13/94	D	Callahan Tunnel [Route 1A Northbound under Boston Inner Harbor]	Boston	0
11/13/94	Е	Sumner Tunnel [Route 1A Southbound under Boston Inner Harbor]	Boston	0

		TABLE 58 – Massachussets – Restricted HM routes			
Desig- nation Date	Route Order	Route Description	City		Restriction(s)
11/13/94	F	Charlestown Tunnel/City Square Tunnel from Interstate 93 to Charlestown	Boston	0	
		TABLE 59. – <u>Massachussetts – Designated NRHM routes</u>			
Desig- nation Date	Route Order	Route Description	C	ity	Designation(s) (A,B,I,P)
06/13/12	A	[PREFERRED THROUGH ROUTE FOR ALL NRHM HAZMATS APPROACHING THE CITY OF BOSTON WITHOUT A POINT OF ORIGIN OR DESTINATION WITHIN THE CITY BETWEEN THE	Bos	ston	A

For vehicles approaching Boston from Quincy and points south, the northbound route starts at Exit 9 on I-93 and continues as follows: Start on I-93 at Exit 9, South on I-93 to its termination at Exit 1 where the roadway continues as I-95N, North on I-95 to Exit 37A to I-93S, South on I-93 to the MA-38 ramp, South on MA-38, South on Maffa Way to Cambridge Street, East on Cambridge Street to Alford Street/MA-99, Northeast on Alford Street/MA-99, End on Alford St./MA-99 Bridge before Everett.

HOURS OF 6:00 AM AND 8:00 PM

For vehicles approaching Boston from Everett and points north, the southbound route starts on MA-99 Bridge before Everett and continues as follows: Start on Alford Street/MA-99 Bridge just before Everett, Southwest on Alford Street/MA-99, Northwest onto Main Street to Mystic Avenue/MA-38, North on the Mystic Avenue to I-93N ramp, North on I-93 to the I-95S ramp, South on I-95 to Exit 12 where the roadway continues as I-93N, North on I-93, End on I-93 at Exit 9. Hazmat through cargoes approaching from other points west, north or south, may access and join the preferred hazmat route at the nearest logical access point outside of Downtown Boston along I-93N, I-93S or I-95.

		TABLE 59. – Massachussetts – Designated NRHM routes		
Desig- nation Date	Route Order	Route Description	City	Designation(s) (A,B,I,P)
06/13/12	A	[PRESCRIBED THROUGH ROUTE FOR ALL NRHM HAZMATS APPROACHING THE CITY OF BOSTON WITHOUT A POINT OF ORIGIN OR DESTINATION WITHIN THE CITY BETWEEN THE HOURS OF 8:00 PM AND 6:00 AM]	Boston	A
		For vehicles approaching Boston from Quincy and points south, the northbound route starts at Exit 9 on I-93 and continues as follows: Start at Exit 9 on I-93, North on I-93, North on I-93 Frontage Road, Northeast on Atlantic Avenue, Northwest onto Cross Street, North on North Washington Street, Northwest on Rutherford Avenue, Northeast on Alford Street/MA-99, End on Alford Street/MA-99 Bridge just before Everett.		
		For vehicles approaching Boston from Everett and points north, the southbound route starts on MA-99 Bridge before Everett and continues as follows: Start at the Alford Street Bridge/MA-99 just before Everett, Southwest on Alford Street/MA-99, Southeast on Rutherford Avenue, South on North Washington Street, Southwest onto John F. Fitzgerald Surface Road, South on Purchase Street, South on Surface Road, South on Albany Street, South on I-93 Frontage Road, South on I-93.		
07/03/06	Bl	Interstate 93 (north) to Frontage Rd., straight on Atlantic Ave., straight on Cross St., right on North Washington St. (northbound route)	Boston	A
06/19/06	B2	New Rutherford Ave. [North] from North Washington St. to Rutherford Ave.	Boston	A
06/19/06	В3	Rutherford Ave. [North] from New Rutherford Ave. to Main St.	Boston	A
06/19/06	B4	Main St [North] from Rutherford Ave. to Mystic Ave.	Boston	A
06/19/06	B5	Mystic Ave. [North] from Main St. to Interstate 93	Boston	A
06/19/06	B6	Interstate 93[North] from Mystic Ave. out of Boston [North]	Boston	A
06/19/06	<b>C</b> 1	Interstate 93 [South] into Boston [Southbound] until Sullivan Sq. [Mystic Ave.]	Boston	A
06/19/06	C2	Mystic Ave. [South] from Interstate 93 to Maffa Way	Boston	A
06/19/06	C3	Maffa Way [South] from Mystic Ave. though roundabout Rutherford Ave.	Boston	A
06/19/06	<b>C</b> 4	Rutherford Ave. [South] from Maffa Way to New Rutherford Ave.	Boston	A
06/19/06	C5	New Rutherford Ave. [South] from Rutherford Ave. to North Washington St.	Boston	A

	TABLE 59. – Massachussetts – Designated NRHM routes					
Desig- nation Date	Route Order	Route Description	City	Designation(s) (A,B,I,P)		
07/03/06	<b>C</b> 6	North Washington St. left on John F. Fitzgerald Expressway Surface Rd., right onto Purchase St., straight on John F. Fitzgerald Expressway Surface Rd., straight on Albany St. to Route 93 (southbound route).	Boston	A		

#### TABLE 60. - State: Michigan

State Agency: MI State Police FMCSA: MI FMCSA Field Office

POC: Sgt. John Holder FMCSA POC: MI Motor Carrier Division Administrator

Address: 333 South Grand Avenue Address: 315 West Allegan Street, Room 219

P.O. Box 30634 Lansing, MI 48933 Lansing, MI 48909 Phone: (517) 853-5990

Web Address: <a href="https://www.michigan.gov/msp/">www.michigan.gov/msp/</a>

### TABLE 61. – Michigan – Restricted HM routes

The of the state o					
Desig- nation Date	Route Order	Route Description	City	County	Restriction(s) (0,1,2,3,4,5,6,7,8,9,i)
04/02/14	A	Ambassador Bridge [Detroit] from Porter St. to Canada [Windsor] [Phone (313) 849-5244]	Detroit	Wayne	1,3,6.2,7,8
04/02/14	В	State Route M-10/Lodge Freeway [Detroit] from Howard St. to Woodward Avc. [Under Cobo Hall (approximately one mile)]	Detroit	Wayne	0
04/02/14	C	Windsor Tunnel [Detroit] from Jefferson Ave. to Canada [Windsor] [Phone: (313) 567-4422]	Detroit	Wayne	0
04/02/14	D	State Route M-10/Lodge Freeway [Detroit] from 8 Mile Rd [South] to Wyoming St.	Detroit	Wayne	1,2,3,5,6,8
03/08/95	Е	Blue Water Bridge [I-69] [Port Huron, MI to Sarnia, Ontario. NOTE: In addition to the listed restrictions, Pyrophoric Liquids prohibited. Contact Michigan Dept. of Transportation for specific restrictions. (810) 984-3131]	Port Huron	St. Clair	1,5,7,9

,		TABLE 61. – Michigan –	Restricted HM	routes		
Desig- nation Date	Route Order	Route Description		City	County	Restriction(s) (0,1,2,3,4,5,6,7,8,9,i)
01/01/90	F	Interstate 696 [County of Oakland] from State to Interstate 75	Route M-10	Royal Oak	Oakland	1,3
10/03/98	G	State Route M-59 [Utica] [1.1 mile from either direction of the Mound F	d exit]	Utica	Macomb	1,3
03/08/95	Н	Mackinac Bridge [1-75] [Mackinac City to St. Ignace. All placarded lo escort by the Mackinac Bridge Authority. Pho 7600.]		Mackinac - St. Ignace	Emmet	0
03/08/95	I	International Bridge [I-75] [All placarded vehicles require an escort. Cont Operations Supervisor at (906) 635-5255 befo Sault Ste. Marie, MI to Sault Ste. Marie, Ontain	re crossing.	Saulte St. Marie	Chippew a	0
		Table 62. – <u>Stat</u>	e: Minnesota			
State Agency: MN DOT POC: Jim Fox Address: Oakdale Bridge Office 3485 Hadley Avenue North Oakdale, MN 55128		FMCSA: FMCSA POC Address:	: MN Moto 380 Jacks Galtier P	CSA Field Cor Carrier I son Street laza, Suite MN 55101	Division Administrator	
Phone: Fax: Web Addr		(651) 215-6330 (651) 366-4497 www.dot.state.mn.us	Phone: (612) 291-6150 Fax: (651) 291-6001			

## TABLE 63. – Minnesota – Restricted HM routes

Desig- nation Date	Route Order	Route Description	Restriction(s) (0,1,2,3,4,5,6,7,8,9,i)
03/09/95	A	Lowry Hill Tunnel [I-94] [Restricted from all hazardous material requiring the vehicle to be marked or placarded. Marked or Placarded trucks should follow signed hazmat truck routes around the tunnel.]	0

### TABLE 64. – State: Mississippi

State Agency: MS Emergency Mgmt. Agency FMCSA: MS FMCSA Field Office

Brian Maske

FMCSA POC: MS Motor Carrier Division Administrator

POC: 1 Mema Dr. Address: 100 West Capitol St., Suite 1049

Pearl, MS 39208 Jackson, MS 39269

(601) 933-6369 **Phone:** (601) 965-4219 **Phone:** (601) 933-6815 **Fax:** (601) 965-4674

Fax: www.msema.org

### TABLE 65. - State: Missouri

No designated or restricted routes as of 03/30/2015

State Agency: No Agency Designated FMCSA: MO FMCSA Field Office

POC: FMCSA POC: MO Motor Carrier Division Administrator

Address: Address: 3219 Emerald Lane, Suite 500 Phone: Jefferson City, MO 65109

Fax: Phone: (573) 636-3246 Fax: (573) 636-8901

No designated or restricted routes as of 03/30/2015

#### TABLE 66. - State: Montana

State Agency: MT DOT FMCSA: MT FMCSA Field Office

POC: Dan Kiely FMCSA POC: MT Motor Carrier Division Administrator

Address: 2701 Prospect Avenue Address: 2880 Skyway Drive

Helena, MT 59604 Helena, MT 59602

Web Address: www.mdt.mt.gov

Address:

Web Address:

No designated or restricted routes as of 03/30/2015

#### TABLE 67. - Montana - Yellowstone National Park

NPS: Yellowstone National Park, NPS FMCSA: MT FMCSA Field Office

NPS POC: Park Superintendent **FMCSA POC:** MT Motor Carrier Division Administrator

Address:

Yellowstone National Park Address:

PO Box 168

Yellowstone National Park, WY 82190-0168 Phone:

(307) 344-2115 Fax:

Phone: Fax: (307) 344-2014

www.nps.gov/vell/index.htm Web Address:

0

2880 Skyway Drive

Helena, MT 59602

(406) 449-5304 (406) 449-5318

TABLE 68. – Montana (Yellowstone National Park) – Restricted HM routes

Desig-Restriction(s) Route nation Route Description (0,1,2,3,4,5,6,Order Date 7,8,9,i)

09/26/94 A US 191 from Mile Post 11 to Mile Post 31

[through Yellowstone National Park]

[This route is under the jurisdiction of the U.S. National Park Service, not the State of Montana. For additional information, contact the Yellowstone Visitor Services Office at

(307) 344-2115.]

TABLE 69. - State: Nebraska

State Agency: NE State Patrol FMCSA: NE FMCSA Field Office

NE Motor Carrier Division Administrator POC: Sgt. Brad Wagner **FMCSA POC:** Address: 3920 West Kearney Street Address: 100 Centennial Mall North, Room 406

Lincoln, NE 68524

Lincoln, NE 68508 Phone: (402) 479-4950 (402) 437-5986 Phone: (402) 479-4002 Fax: Fax: (402) 437-5837

Web Address: www.statcpatrol.ncbraska.gov

TABLE 70. – Nebraska – Designated HRCQ/RAM routes

Desig- nation Date	Route Order	Route Description	Designation(s) (A,B,I,P)
08/03/88	A	Interstate 680 from Interstate 80 to Iowa [Use in lieu of I-80 in the Omaha area.]	P

#### TABLE 71. - State: Nevada

FMCSA: NV FMCSA Field Office No Agency Designated **State Agency:** 

NV Motor Carrier Division Administrator POC: **FMCSA POC:** 

Address: Address: 705 N. Plaza St., Suite 204 Phone: Carson City, NV 89701

Phone: (775) 687-5335 Fax: Fax: (775) 687-8353

No designated or restricted routes as of 03/30/2015

### TABLE 72. - State: New Hampshire

NH Dept. of Safety FMCSA: NH FMCSA Field Office **State Agency:** 

Sgt. John P. Begin **FMCSA POC:** NH Motor Carrier Division Administrator POC:

State Police - Troop G Address: 70 Commercial St., Suite 102

Address: 33 Hazen Dr. Concord, NH 03301

Concord, NH 03305 Phone: (603) 228-3112

Phone: (603) 223-8778 Fax: (603) 223-0390 Fax: (603) 271-1760

No designated or restricted routes as of 03/30/2015

www.nh.gov/safety/

Web Address:

## TABLE 73. – State: New Jersey

State Agency: NJ State Police **FMCSA:** NJ FMCSA Field Office

POC: Lt. Lance Tokash **FMCSA POC:** NJ Motor Carrier Division Administrator

Address: 3925 US Route 1 One Independence Way, Suite 120 Address:

Princeton, NJ 08540 Princeton, NJ 08540

Phone: (609) 452-2601 ext. 5913 Phone: (609) 275-2604 (609) 452-8495 (609) 275-5108 Fax: Fax:

Web Address: www.njsp.org

No designated or restricted routes as of 03/30/2015

## TABLE 74. - State: New Mexico

**State Agency:** NM Dept. of Homeland Security & **FMCSA:** NM FMCSA Field Office

Emergency Mgmt. **FMCSA POC:** NM Motor Carrier Division Administrator

Don Shainin Address: 2400 Louisiana Blvd., NE, Suite 520

POC: P.O. Box 27111 Albuquerque, NM 87110

Santa Fe, NM 87502 (505) 346-7858 Address: Phone: Phone: (505) 476-9628 Fax: (505) 346-7859

# TABLE 74. – State: New Mexico

Fax: Web Address: (505) 476-9695 www.nmdhsem.org

# TABLE 75. – New Mexico – Designated HRCQ/RAM routes

Desig- nation Date	Route Order	Route Description	City	Designation(s) (A,B,I,P)
04/30/99	A	Southern Route to WIPP facility: From the Texas – New Mexico border [MP 0.000] north on US 285 through Loving to the Junction on US 285 and US 62/180 [MP 31.180] in Carlsbad; east on US 62/180 to the WIPP north access road [MP 64.857].		P
		If and when a south Carlsbad Relief Route is available, it shall be used instead of the route through the city. Currently posted "truck routes" shall not be used.		
		Note: This designation is based on 18 NMAC 20.9 (Designation of Highway Routes for the Transport of Radioactive Materials).		
01/01/14	В	Negotiated Alternate Route A to WIPP facility: An alternate Southern Route departing US 285 at the inspection point west of Loving, traveling north on NM 31 to the junction with NM 128 (also known as the Jal Highway), proceeding east on NM 128 to the South Access Road, north on the South Access Road, terminating at the WIPP facility (reduces the designated route length by approximately 25 miles).		P
		[Shall terminate on or before 12/31/2014, unless earlier terminated by 30-day written notice.]		
01/01/14	C	Negotiated Alternate Route B to WIPP facility: An alternate Southern Route beginning at the TX/NM border on Interstate 20 at Big Spring, TX, proceeding west on TX/NM 176 to the junction with NM 18, continuing south on NM 18 to Jal, NM and turning west on NM 128 to the WIPP South Access Road, terminating at the WIPP facility (reduces the designated route length by approximately 93 miles).		P
		[Shall terminate on or before 12/31/2014, unless earlier terminated by 30-day written notice.]		

		TABLE 75. – New Mexico – Designated HRCQ/RAM routes		
Desig- nation Date	Route Order	Route Description	City	Designation(s) (A,B,I,P)
04/30/99	D	Western Route to WIPP facility: From the Arizona – New Mexico border [MP 0.000] east on I-40 through Gallup, Thoreau, Grants, Albuquerque and Moriarty to the junction of I-40 and US 285 [MP 218.128], Exit 218 at Clines Corners; south on US 285 through Encino, Vaughn, Roswell (along the Roswell Relief Route) [MP 119.930] and Artesia to the junction of US 285 and NM 200 North of Carlsbad [38.940] East on NM 200 (Carlsbad Relief Route) to the Junction of US 62/180 east of Carlsbad [38.789], east on US 62/180 to the WIPP north access road [MP 64.652].		P
		Relief Routes are available; they shall be used instead of the route through each respective city. Currently posted "truck routes" shall not be used.		
		Note: This designation is based on 18 NMAC 20.9 (Designation of Highway Routes for the Transport of Radioactive Materials).		
04/30/99	E	Los Alamos National Laboratory to WIPP facility: From the Los Alamos National Laboratory in Los Alamos County Tech Area 54, [MP 0.000] east on the Los Alamos Truck Route to the junction of the Los Alamos Truck Route and NM 4; east on NM 4 to the junction of NM 4 and NM 502; [MP 68.186] east on NM 502 to the junction of NM 502 [18.081] and US 84/285 at Pojoaque; south on US 84/285 [MP 181.251] to the junction of US 84/285 and NM 599; [MP 167.443] south on NM 599 to the junction of NM 599 and I-25; north on I-25 to the junction of I-25 and US 285 [MP 292.185], Exit 290]; south on US 285 through Clines Corners, Encino, Vaughn, Roswell (along the Roswell Relief Route) and Artesia to the junction of US 285 and NM 200 North of Carlsbad [38.940] East on (NM 200 Carlsbad Relief Route) to the Junction of US 62/180 east of Carlsbad [38.789], east on US 62/180 to the WIPP north access.		P
		Relief Routes are available; they shall be used instead of the route through each respective city. Currently posted "truck routes" shall not be used, except for the Los Alamos Truck Route as stated above.		
		Note: This designation is based on 18 NMAC 20.9 (Designation of Highway Routes for the Transport of Radioactive Materials).		

		TABLE 75. – New Mexico – Designated HRCQ/RAM routes		
Desig- nation Date	Route Order	Route Description	City	Designation(s) (A,B,I,P)
04/30/99	F	Northern Route to WIPP facility: From the Colorado – New Mexico border [MP 462.124] south on I-25 through Raton, Springer, and Las Vegas to the junction of I-25 and US 285 [MP292.185], Exit 290 near Santa Fe; south on US 285 through Clines Corners, Encino, Vaughn, Roswell (along the Roswell Relief Route) [MP 119.930] and Artesia to the junction of US 285 and NM 200 North of Carlsbad [38.940] East on NM 200 (Carlsbad Relief Route) to the Junction of US 62/180 east of Carlsbad [38.789], east on US 62/180 to the WIPP north access road [MP 64.652].		P
		Relief Routes are available; they shall be used instead of the route through each respective city. Currently posted "truck routes" shall not be used.  Note: This designation is based on 18 NMAC 20.9 (Designation of Highway Routes for the Transport of Radioactive Materials).		
01/01/14	G	Negotiated Alternate Route C to WIPP Facility: An alternate Northern Route departing US 285 at the intersection of the WIPP Relief Route (also known as the Loop Road) north of Carlsbad traveling east to the junction of US 62/180, continuing east on US 62/180 to NM 31, which heads south to NM 128, and then proceeding east on NM 128 to the South Access Road, terminating at the WIPP site (increases the designated route length by approximately 10 miles).		P
		[Shall terminate on or before 12/31/2014, unless earlier terminated by 30-day written notice.]		
04/30/99	Н	Eastern Route to WIPP facility: From the Texas – New Mexico border [MP 373.530] west on I-40 through Tucumcari to the junction of I-40 and US 54 [MP 276.836], Exit 275 at Santa Rosa; west on US 54 through Pastura to the junction of US 54 and US 285 at Vaughn; south on US 285 through Roswell (along the Roswell Relief Route) [MP 119.930] and Artesia to the junction of US 285 and NM 200 North of Carlsbad [38.940] East on (NM 200 Carlsbad Relief		P
		Route) to the Junction of US 62/180 east of Carlsbad [38.789], east on US 62/180 to the WIPP north access road [MP 64.857].		

		TABLE 75. – New Mexico – Designated HRCQ/RAM routes		
Desig- nation Date	Route Order	Route Description	City	Designation(s) (A,B,I,P)
		Relief Routes are available; they shall be used instead of the route through each respective city. Currently posted "truck routes" shall not be used.		
		Note: This designation is based on 18 NMAC 20.9 (Designation of Highway Routes for the Transport of Radioactive Materials)		

## TABLE 76. – New Mexico – Designated NRHM routes

Desig- nation Date	Route Order	Route Description	City	Designation(s) (A,B,I,P)
02/18/91	A1	Interstate 10 [within Las Cruces city Limits]	Las Cruces	A
02/18/91	A2	Interstate 25 [within Las Cruces city Limits]	Las Cruces	A
02/18/91	A3A	US 70 from East City Limits [Las Cruces near Organ] to Interstate 25	Las Cruces	A

## TABLE 77. – State: New York

State Agency: POC:	New York City Fire Dept. Sandy Camacho	FMCSA: FMCSA POC: Address:	NY FMCSA Field Office NY Motor Carrier Division Administrator Leo W. O'Brien Federal Bldg.
Address:	Bureau of Operations 9 Metro Tech Center Brooklyn, NY 11201	Address.	Clinton Avenue & N. Pearl St. Albany, NY 12207
Phone:	(718) 999-2464	Phone:	(518) 431-4145
Web Address:	www.nyc.gov/html/	Fax:	(518) 431-4140
	fdny/html/home2.shtml		

Note: New York City Fire Department already established a specific route ordering approach for designated NRHM routes (i.e., NYC Route 1, NYC Route 2, etc.). As a result, FMCSA chose not to include an FMCSA route order column in Table 79.

		TABLE 78. – New York – Restricted HM routes			
Desig- nation Date	Route Order	Route Description	City	County	Restriction(s) (0,1,2,3,4,5,6,7,8,9,i)
01/06/95	A	City of New York Hazmat Restrictions [For shipments of Hazardous Cargo through the City without pickup or delivery within the City, to piers, airports, and shipping terminals, hazardous cargo transportation prohibited by City, State, Federal law or regulation shall not be permitted to enter or pass through New York City, except where specifically authorized by authorized governmental agencies and the Fire Commissioner. Such shipments shall conform to routes, times, and safety conditions specified by the Fire Commissioner. (Such designated routes are listed here in the FMCSA National Hazardous Material Route Registry.)  Motor Vehicles conforming to Fire Department specifications and under Fire Department permit may be used to transport allowable	New York	All	0
		Hazardous Cargo in accordance with Chapter 4 of Title 27 Administrative Code and the rules and regulations of the Fire Commissioner without conformance to the routing, time, escorts, and other restrictions and such "permitted" vehicles must be used for deliveries for storage and/or use or for pickup in the City.			
		Hazardous cargo shipments shall transit the City only during non-rush hours. Shipments of explosives are permitted only during daylight hours, except that shipments at night may be allowed in individual cases for escorted shipments as pursuant to Administrative Code 27-4019(b). Times for shipments are as follows:			
		Monday through Friday: For explosives, and prohibited materials for which specific permission has been given by Fire Department: 10:00 A.M. to 3:00 P.M. and 7:00 P.M. to 6:00 A.M. For all other - hazardous cargo: 9:00 A.M. to 4:00 P.M. and -6:00 P.M. to 7:00 A.M. Saturday, Sunday, and Holidays: As traffic conditions permit, consistent with the rules and regulations of government agencies and/or authorities having jurisdiction.]			
01/06/95	В	Verrazano Bridge [Contact the FDNY (718) 403-1580 for more information.]	New York (Staten Island & Brook- lyn)	Rich- mond & Kings	1

Table 79. –	New York -	Designated	NRHM routes

Desig- nation Date	Route Description	City	County	Designation(s) (A,B,I,P)
01/06/95	City of New York Escort Rendezvous Points [Escorts by a fully manned fire department engine company shall be required for all permitted Class "A", Class "B", and Class "C" explosives (over 50 pounds in weight) from point of entry into the City until its exit from the City pursuant to 27-4034(j) Administrative Code of the City of New York. The fire commissioner reserves the right to require escorts for any hazardous cargo shipment when he deems necessary. Notification of arrival of explosives shipments shall be made 48 hours in advance by calling the notification desk in the chief of department's office (718) 403-1580.	New York	All	В
	Shipments from North Shore Long Island: Meet at safety area of Westbound Long Island Expressway (1-495) on the right side between Lakeville Road and Little Neck Parkway.			
	Shipments from South Shore Long Island: Meet at northwest corner of intersection of Sunrise Highway (State 27) between Hook Creek Blvd. and 246th Street.			
	From Upstate New York or New England via New England Thruway (I-95): exit at Connors Street exit, proceed on New England Thruway Service Road to Connors Street to meet Fire Department escort.			
	From Upstate New York and New England via New York Thruway (I-87): exit into Service Area of Major Deegan Expressway located between Westchester County line and the East 233rd street exit of the expressway, to meet Fire Department escort.			
	From NJ via Goethals, Bayonne, Outerbridge Crossing, and George Washington Bridges: Meet at Adm. Bldg - Toll Plaza.			
	From J.F.K. International Airport: Meet in front of the Major Robert Fitzgerald Building #111 on the inbound service road of the Federal Circle.			
	From LaGuardia Airport: Meet at Marine Air Terminal P.A.N.Y.N.J. Police Building, entering at 82nd Street entrance to LaGuardia Airport.]			

TABLE 79. – New York – Designated NRHM routes

Desig- nation Date	Route Description	City	County	Designation(s) (A,B,I,P)
01/06/95	NYC Route 1: From NJ to western Westchester County and upstate New York [George Washington Bridge (upper level) to Washington Expressway (without detour on City streets) via the Alexander Hamilton Bridge to the Major Deegan Expressway to New York Thruway (I-87).	Washington Heights	New York & Westchester	A
01/07/05	Note: Reverse routing permitted. Rendezvous with escort if required.]		NI 37 a.d. 92	٨
01/06/93	NYC Route 2: From NJ to eastern Westchester County, upstate New York, and New England [George Washington Bridge (upper level) to Washington Expressway (without detour on City streets) via the Alexander Hamilton Bridge directly to Cross Bronx Expressway (I-95) to Bruckner Interchange, continue on Bruckner Expressway to New England Thruway (I-95).		New York & Westchester	A

Note: Reverse routing permitted. Rendezvous with escort if required.]

	TABLE 79. – New York – Designated NRHM routes			
Desig- nation Date	Route Description	City	County	Designation(s) (A,B,I,P)
01/06/95	NYC Route 3: From NJ to Nassau and Suffolk Counties [NYC Route 3(i): George Washington Bridge (upper level) via Washington Expressway (without detour on City streets) via the Alexander Hamilton Bridge directly to Cross Bronx Expressway (I-95), east on Cross Bronx Expressway (I-95) to Throgs Neck Bridge, south across Throgs Neck Bridge to Clearview Expressway (I-295) to Long Island Expressway, east on Long Island Expressway (I-495) to Nassau and/or Suffolk Counties.		Nassau & Suffolk	A
	NYC Route 3(ii): Use either NYC Route 3(ii)A, 3(ii)B, or 3(ii)C THEN, East on Staten Island Expressway (I-278) to Verrazano Bridge, cross upper level of Verrazano Bridge to Brooklyn Queens Expressway (I-278), then east on Brooklyn Queens Expressway (I-278) to Long Island Expressway (I-495), then east on Long Island Expressway (I-495) to Nassau and/or Suffolk Counties.			
	NYC Route 3(ii)A: Outerbridge crossing to West Shore Expressway, North on West Shore Expressway (State 440) to Staten Island Expressway (I-278).			
	NYC Route 3(ii)B: Bayonne Bridge to Willowbrook Expressway (State 440) south to Staten Island Expressway (I-278).			
	NYC Route 3(ii)C: Goethals Bridge to Staten Island Expressway (I-278).			
	Note: Reverse routing permitted. Rendezvous with escort if required. Hazardous cargo requiring escort (i.e. explosives) shall use route via George Washington Bridge only to minimize travel time within the city. Explosives are prohibited on Verrazano Bridge.]			

TABLE 79. – New York – Designated NRHM routes

	TIDEL 17. NOW TOIR DESIGNATION TOUTED			
Desig- nation Date	Route Description	City	County	Designation(s) (A,B,I,P)
01/06/95	NYC Route 4: From Upstate NY or New England to Nassau and Suffolk Counties [NYC Route 4(i): New England Thruway (I-95) (to Connors Street exit to meet escort if required), to Bruckner Expressway (I-95) to Throgs Neck Expressway (I-295), to Throgs Neck Bridge, to Clearview Expressway (I-295), to Long Island Expressway (I-495), east on Long Island Expressway to City Line.  NYC Route 4(ii): New York State Thruway (I-87) south to Major Deegan Expressway (I-87), to Cross Bronx Expressway (I-95), east to Bruckner Expressway (I-278) to Throgs Neck Bridge, to Clearview		Nassau & Suffolk	A
	Expressway (I-295), to Long Island Expressway (I-495), east on Long Island Expressway to City Line.  Note: See NYC Route 25 for alternate routes. Reverse routing permitted. Rendezvous with escort if required.]			
01/06/95	NYC Route 5: From NJ to LaGuardia Airport via Goethals Bridge [Goethals Bridge to Staten Island Expressway (I-278) to Verrazano Narrows Bridge (upper level) to Brooklyn Queens Expressway (I-278) to Astoria Blvd. (exit 39), east to 82nd Street then north on 82nd Street to LaGuardia Airport.			A
	Note: Reverse routing permitted. Rendezvous with escort if required. Explosives prohibited on Verrazano Bridge.]			
01/06/95	NYC Route 6: From NJ to LaGuardia Airport via Outerbridge Crossing [Outerbridge Crossing to West Shore Expressway (State 440) to Staten Island Expressway (I-278) east to Verrazano Narrows Bridge (upper level) to Brooklyn Queens Expressway (I-278) to Astoria Blvd. (exit 39), east to 82nd Street then north on 82nd Street to LaGuardia Airport.			A
	Note: Reverse routing permitted. Rendezvous with escort if required. Explosives prohibited on Verrazano Bridge.]			

TABLE 79. – New York – Designated NRHM routes

Desig- nation Date	Route Description	City	County	Designation(s) (A,B,I,P)
01/06/95	NYC Route 7: From NJ to LaGuardia Airport via George Washington Bridge [George Washington Bridge (upper level) via Washington Expressway (without detour on City streets) via the Alexander Hamilton Bridge directly to Cross Bronx Expressway (I-95), east on Cross Bronx Expressway (I-95) to Throgs Neck Bridge, south across Throgs Neck Bridge to Clearview Expressway (I-295) to Long Island Expressway (I-495), west on L.I.E. (I-495) to Van Wyck Expressway (I-678), north on Van Wyck Expressway (I-678) to Northern Blvd. (25A), west on Northern Blvd. to Astoria Blvd. West on Astoria Blvd to 82nd Street, north on 82nd Street to LaGuardia Airport.			A
	Note: See NYC Route 25 for alternate routes. Reverse routing permitted. Rendezvous with escort if required.]			
01/06/95	NYC Route 8: From Long Island to LaGuardia Airport [NYC Route 8(i): Long Island Expressway (I-495) West to Van Wyck Expressway (I-678), North to Northern Blvd. (25-A), West to Astoria Blvd., Astoria Blvd. to 82nd Street, North on 82nd Street to LaGuardia Airport.			A
	NYC Route 8(ii): Long Island Expressway (I-495) West to Brooklyn Queens Expressway (I-278) East to Astoria Blvd. (Exit 39) East to 82nd Street, North on 82nd to LaGuardia Airport.			
	NYC Route 8(iii): West on Sunrise Highway (State 27) to North Conduit Blvd. to Van Wyck Expressway (I-678), North on Van Wyck Expressway (I-678) to Northern Blvd. (25-A), West to Astoria Blvd., Astoria Blvd. to 82nd Street, North on 82nd Street to LaGuardia Airport.			
	NYC Route 8(iv): West on Sunrise Highway (State 27) to North Conduit Blvd. to Van Wyck Expressway (I-678), North on Van Wyck Expressway (I-678) to Long Island Expressway (I-495), West to Brooklyn Queens Expressway (I-278), East to Astoria Blvd. (Exit 39), East to 82nd Street, North on 82nd Street to LaGuardia Airport.			
	Note: Reverse routing permitted. Rendezvous for escort if required.]			

TABLE 79. – New York – Designated NRHM routes

	TABLE 79. – New York – Designated NRHM routes			
Desig- nation Date	Route Description	City	County	Designation(s) (A,B,I,P)
01/06/95	NYC Route 9: From New England or upper New York State to LaGaurdia Airport [NYC Route 9(i): New England Thruway (I-95) south take to LaGuardia Airport (to Connors Street exit to meet escort, if required), to Bruckner Expressway (I-95) to Throgs Neck Expressway (I-295), via Throgs Neck Bridge to Clearview Expressway (I-295) to Long Island Expressway (I-495), west to Brooklyn Queens Expressway (I-278) east, to Astoria Blvd. (exit 39), east to 82nd Street, then north on 82nd Street to LaGuardia Airport.			A
	NYC Route 9(ii): New York State Thruway (I-87) south to Major Deegan Expressway (I-87) to Cross Bronx Expressway (I-95) east to Bruckner Expressway (I-278) to Throgs Neck Bridge, to Clearview Expressway (I-295), to Long Island Expressway (I-495) west, to Brooklyn Queens Expressway (I-278) east, to Astoria Blvd. (Exit 39), east to 82nd Street, then north on 82nd Street to LaGuardia Airport.			
	Note: See NYC Route 25 for alternate routes. Reverse routing permitted. Rendezvous with escort if required.]			
01/06/95	NYC Route 10: From New Jersey to J.F.K. International Airport via Goethals Bridge [From New Jersey via Goethals Bridge to Staten Island Expressway (I-278) to Verrazano-Narrows Bridge (upper level), Brooklyn Queens Expressway (I-278) east to Long Island Expressway (I-495), east to Van Wyck Expressway (I-678), south on Van Wyck Expressway (I-678) to J.F.K. International Airport.			A
	Note: Reverse routing permitted. Rendezvous with escort if required. Explosives prohibited on Verrazano Bridge.]			

	TABLE 17. New York Designated Mitth Toutes			
Desig- nation Date	Route Description	City	County	Designation(s) (A,B,I,P)
01/06/95	NYC Route 11: From New Jersey to J.F.K. International Airport via Outerbridge Crossing [From New Jersey via Outerbridge Crossing to West Shore Expressway (State 440) to Staten Island Expressway (I-278) to Verrazano-Narrows Bridge (upper level), to Brooklyn Queens Expressway east (I-278) to Long Island Expressway (I-495), East on Long Island Expressway (I-495) to Van Wyck Expressway (I-678), South on Van Wyck Expressway (I-678) to J.F.K. International Airport.  Note: Reverse routing permitted. Rendezvous with escort if required. Explosives prohibited on			A
01/06/95	Verrazano Bridge.]  NYC Route 12: From New Jersey to J.F.K. International Airport via George Washington Bridge (upper			A
	level) [From New Jersey via George Washington Bridge (upper level), via Washington Expressway (without detouring onto City streets) via the Alexander Hamilton Bridge directly to Cross Bronx Expressway (I-95), east on Cross Bronx Expressway (I-95), to Throgs Neck Bridge, south across Throgs Neck Bridge to Clearview Expressway (I-295) to Long Island Expressway (I-495), west to Van Wyck Expressway (I-678), south on Van Wyck Expressway (I-678) to J.F.K. International Airport.			
	Note: See NYC Route 25 for alternate routes. Reverse routing permitted. Rendezvous with escort if required.]			

Desig- nation Date	Route Description	City	County	Designation(s) (A,B,I,P)
01/06/95	NYC Route 13: From New England and upper New York State to J.F.K. International Airport [NYC Route 13(i): New England Thruway (I-95), south (to Connors Street exit to meet escort, if required) to Bruckner Expressway (I-95), to Throgs Neck Expressway (I-295), via Throgs Neck Bridge to Clearview Expressway (I-295), to Long Island Expressway (I-495) west on Long Island Expressway (I-495) to Van Wyck Expressway (I-678), south on Van Wyck Expressway (I-678), to J.F.K. International Airport.			A
	NYC Route 13(ii): New York State Thruway (I-87) south to Major Deegan Expressway (I-87) to Cross Bronx Expressway (I-95), east to Bruckner Expressway (I-278) to Throgs Neck Bridge, to Clearview Expressway (I-295) to L.I. Expressway (I-495) west to Van Wyck Expressway (I-678), south on Van Wyck Expressway (I-678) to J.F.K. Airport.			
	Note: See NYC Route 25 for alternate routes. Reverse routing permitted. Rendezvous with escort if required.]			
01/06/95	NYC Route 14: From Long Island to J.F.K. International Airport [NYC Route 14(i): West on Long Island Expressway (I-495) to Van Wyck Expressway (I-676), south on Van Wyck Expressway (I-678) to J.F.K. International Airport.			A
	NYC Route 14(ii): West on Sunrise Highway (State 27) to North Conduit Blvd. to Van Wyck Expressway (I-678), south on Van Wyck Expressway (I-678) to J.F.K. International Airport.			
	NYC Route 14(iii): West on Sunrise Highway (State 27) to North Conduit Blvd. to Rockaway Blvd., or 150th Street, to J.F.K. International Airport.			
	Note: Reverse routing permitted. Rendezvous with escort if required.]			

Desig- nation Date	Route Description	City	County Desig	nation(s) B,I,P)
01/06/95 NYC Route 15: F	rom New Jersey to Staten Island Piers	· · · · · · · · · · · · · · · · · · ·	A	

[NYC Route 15(i): From New Jersev via Bayonne Bridge Plaza via Willowbrook Expressway (State 440) to Staten Island Expressway (I-278), west on Staten Island Expressway to Western Avenue, north on Western Avenue to Richmond Terrace, east on Richmond Terrace to Northside Piers, or Staten Island Expressway, east to Bay Street Exit, then local streets to east side piers.

NYC Route 15(ii): From Goethals Bridge Plaza via Staten Island Expressway (I-278) to Forest Avenue, north on Forest Avenue to Goethals Road North, west on Goethals Road North to Western Avenue, north on Western Avenue to Northside Piers, or Staten Island Expressway east to Bay Street exit, then local streets to east side piers.

NYC Route 15(iii): From Outerbridge Crossing via West Shore Expressway (State 440) and Staten Island Expressway (I-278), west on Staten Island Expressway to Western Avenue, north on Western Avenue to Richmond Terrace, then local streets for Northside piers, or Staten Island Expressway east to Bay Street exit, then local streets to east side piers.

Note: Reverse routing permitted. Rendezvous with escort if required.

TABLE 79. – New York – Designated NRHM routes

	THE TOTAL DESIGNATION OF THE PROPERTY OF THE P			
Desig- nation Date	Route Description	City	County	Designation(s) (A,B,I,P)
01/06/95	NYC Route 16: From New Jersey to Brooklyn Piers [NYC Route 16(i): From Bayonne Bridge, south via Willowbrook Expressway (State 440) to Staten Island Expressway (I-278), east to Verrazano-Narrows Bridge (upper level) to Brooklyn Queens Expressway (I-278), cast on Brooklyn Queens Expressway (I-278), east on Brooklyn Queens Expressway (I-278) to nearest exit to location of pier then local streets to pier.  NYC Route 16(ii): From New Jersey via Goethals Bridge to Staten Island Expressway (I-278) to Verrazano-Narrows Bridge (upper level), to Brooklyn Queens Expressway (I-278), east on Brooklyn Queens Expressway (I-278) to nearest exit to location of pier then local streets to pier.			A
	NYC Route 16(iii): From New Jersey via Outerbridge Crossing to West Shore Expressway (State 440) to Staten Island Expressway (I-278) to Verrazano-Narrows Bridge (upper level), to Brooklyn Queens Expressway (I-278), east on Brooklyn Queens Expressway (I-278) to nearest exit to location of pier, local streets to pier.			
	Note: Reverse routing permitted. Rendezvous with escort if required. Explosives prohibited on Verrazano Bridge.]			
01/06/95	NYC Route 17(i): From New Jersey to Manhattan Piers via George Washington Bridge [NYC Route 17(i): From New Jersey via George Washington Bridge (upper level), exit at 178th Street and Fort Washington Avenue, east on 178th Street to Amsterdam Avenue, south on Amsterdam Avenue to Cathedral Parkway (110th Street), east on 110th Street to Columbus			A
	Avenue, south on Columbus Avenue to west 57th Street, west on 57th Street to 11th Avenue, south on 11th Avenue to 55th Street, west on 55th Street to 12th Avenue, 12th Avenue north or south to pier location.			
	Note: Reverse routing permitted. Rendezvous with escort if required. In area of 12th Street, 12th Avenue becomes West Street.]			

	TABLE 19 New Tork - Designated INCTINITIONIES			
Desig- nation Date	Route Description	City	County	Designation(s) (A,B,I,P)
01/06/95	NYC Route 17(ii)A and 17(ii)B: From New Jersey to Manhattan Piers via Lincoln Tunnel [NYC Route 17(ii)A: Lincoln Tunnel to west side piers north of Lincoln Tunnel: From Lincoln Tunnel, exit at Dyer Avenue (40th Street) north on Dyer Avenue to 41st Street, west (left) on 41st Street, to 12th Avenue (right turn at 12th Avenue adjacent to elevated structure of West Side Highway, continue north on 12th Avenue to piers.			A
	Return NYC Route 17(ii)A: Return route to Lincoln Tunnel: South on 12th Avenue (at 43rd Street, move to left traffic lane to exit at 42nd Street), east (left turn) at 42nd Street on block to 11th Avenue, turn south (right) at 11th Avenue, continue south on 11th Avenue for two blocks (follow signs to Lincoln Tunnel), east (left) on 40th Street to Lincoln Tunnel entrance at Galvin Avenue.			
	NYC Route 17(ii)B: Lincoln Tunnel to west side piers south of Lincoln Tunnel: From Lincoln Tunnel exit at Dyer Avenue (40th Street) north on Dyer Avenue to 41st Street, west (left) on 41st Street to 12th Avenue, south (left) on 12th Avenue (under elevated structure of West Side Highway to southbound traffic lane of 12th Avenue) continue south on 12th Avenue and/or West Street to piers.			
	Return NYC Route 17(ii)B: Return route to Lincoln Tunnel: North on West Street to 12th Avenue, north on 12th Avenue to 40th Street, east on 40th Street across 11th Avenue to Galvin Avenue entrance to Lincoln Tunnel.			
	Note: In area of 12th Street, 12th Avenue becomes West Street.]			

	TABLE 79. – New York – Designated NRHM routes			
Desig- nation Date	Route Description	City	County	Designation(s) (A,B,I,P)
01/06/95	NYC Route 17(ii)C and 17(ii)D: From New Jersey to Manhattan Piers via Holland Tunnel [NYC Route 17(ii)C: Holland Tunnel to west side piers north of Holland Tunnel: Exit from Holland Tunnel at Hudson Street, north (right turn) on Hudson Street to Canal Street, west (left turn) on Canal Street to West Street, north (right turn) on West Street, continue north on West Street and/or 12th Avenue, to piers.	Manhattan	New York	A
	Return NYC Route 17(ii)C: Return route to Holland Tunnel: South on 12th Avenue and continue south on West Street to Canal Street, east (left turn) on Canal Street to Hudson Street, then north (left turn) at Hudson Street to Holland Tunnel entrance.			
	NYC Route 17(ii)D: Holland Tunnel to west side piers south of Holland Tunnel: Exit from Holland Tunnel at Hudson Street, north (right turn) on Hudson Street to Canal Street, west (left turn) on Canal Street to West Street, north (right turn) on West Street to west Houston Street, make "U" turn from north bound traffic lane under elevated West Side Highway to south bound traffic lane of West Street, continue south on West Street to piers.			
	Return NYC Route 17(ii)D: North on West Street to Canal Street, east (right turn) on Canal Street to Hudson Street, then north (left turn) on Hudson Street to Holland Tunnel entrance.			

Note: In area of 12th Street, 12th Avenue becomes West Street.]

Route Description	City	County	Designation(s) (A,B,I,P)
NYC Route 17(ii)E: From New Jersey, via George Washington Bridge, Lincoln or Holland Tunnels to lower east side (East River) piers [Utilize routes 17(ii)A through 17(ii)D, continue south on 12th Avenue or West Street, south on West Street to Battery Park Underpass (head room 12' 11"), enter Battery Park Underpass and exit on South Street, continue north on South Street and/or marginal street under clevated F.D.R. Drive to location of pier Return route: Proceed south on marginal street under elevated F.D.R. Drive and/or South Street to Battery Park Underpass, enter Battery Park Underpass and exit on West Street, proceed north on West Street and/or 12th Avenue, continue as per routes 17(ii)A through 17(ii)D to Lincoln and Holland Tunnels respectively, and, for George Washington Bridge, proceed north on 12th Avenue to 57th Street, east on 57th Street to Amsterdam Avenue, north on Amsterdam Avenue to 179th Street, west on 179th Street to George Washington Bridge.  Note: Rendezvous with escort if required. In area of 12th Street, 12th Avenue becomes West Street.]			A
NYC Route 18(i): From New England to Manhattan piers [South on New England Thruway (I-95) (to Connors Street exit to meet escort if required), to Bruckner Expressway (I-278), to Willis Avenue and Third Avenue exit on 135th Street, west on 135th Street Third Avenue, south on Third Avenue across 3rd Avenue Bridge to 129th Street, east on 129th Street to Second Avenue, south on Second Avenue to East 125th Street. Return route: From Manhattan Piers to upstate New York, Westchester County, and New England.			A
Reverse NYC Route 18(i) to 12th Avenue, north to West 57th Street, then east on West 57th Street to Amsterdam Avenue, north on Amsterdam Avenue to 125th Street, east to 1st Avenue, north on 1st Avenue to Willis Avenue Bridge, across Willis Avenue Bridge to Bruckner Blvd., Bruckner Blvd. to 138th Street entrance to Bruckner Expressway (I-278), east and north on Bruckner Expressway (I-278) to New England Thruway (I-95), then New England Thruway (I-95) north to City line.			
	NYC Route 17(ii)E: From New Jersey, via George Washington Bridge, Lincoln or Holland Tunnels to lower east side (East River) piers [Utilize routes 17(ii)A through 17(ii)D, continue south on 12th Avenue or West Street, south on West Street to Battery Park Underpass (head room 12'11"), enter Battery Park Underpass and exit on South Street, continue north on South Street and/or marginal street under clevated F.D.R. Drive to location of pier Return route: Proceed south on marginal street under clevated F.D.R. Drive and/or South Street to Battery Park Underpass, enter Battery Park Underpass and exit on West Street, proceed north on West Street and/or 12th Avenue, continue as per routes 17(ii)A through 17(ii)D to Lincoln and Holland Tunnels respectively, and, for George Washington Bridge, proceed north on 12th Avenue to 57th Street, east on 57th Street to Amsterdam Avenue, north on Amsterdam Avenue to 179th Street, west on 179th Street to George Washington Bridge.  Note: Rendezvous with escort if required. In area of 12th Street, 12th Avenue becomes West Street.]  NYC Route 18(i): From New England to Manhattan piers  [South on New England Thruway (I-95) (to Connors Street exit to meet escort if required), to Bruckner Expressway (I-278), to Willis Avenue and Third Avenue exit on 135th Street, west on 135th Street  Third Avenue, south on Third Avenue across 3rd Avenue Bridge to 129th Street, east on 129th Street to Second Avenue, south on Second Avenue to East 125th Street. Return route: From Manhattan Piers to upstate New York, Westchester County, and New England.  Reverse NYC Route 18(i) to 12th Avenue, north to West 57th Street, then east on West 57th Street to Amsterdam Avenue, north on Amsterdam Avenue to 125th Street, east to 1st Avenue, north on 1st Avenue to Willis Avenue Bridge, across Willis Avenue Bridge to Bruckner Blvd., Bruckner Blvd. to 138th Street entrance to Bruckner Expressway (I-278), east and north on Bruckner Expressway (I-278)	NYC Route 17(ii)E: From New Jersey, via George Washington Bridge, Lincoln or Holland Tunnels to lower east side (East River) piers [Utilize routes 17(ii)A through 17(ii)D, continue south on 12th Avenue or West Street, south on West Street to Battery Park Underpass (head room 12' 11"), enter Battery Park Underpass and exit on South Street, continue north on South Street and/or marginal street under clevated F.D.R. Drive to location of pier Return route: Proceed south on marginal street under clevated F.D.R. Drive and/or South Street to Battery Park Underpass, enter Battery Park Underpass and exit on West Street, proceed north on West Street and/or 12th Avenue, continue as per routes 17(ii)A through 17(ii)D to Lincoln and Holland Tunnels respectively, and, for George Washington Bridge, proceed north on 12th Avenue to 57th Street, east on 57th Street to Amsterdam Avenue, north on Amsterdam Avenue to 179th Street, west on 179th Street to George Washington Bridge.  Note: Rendezvous with escort if required. In area of 12th Street, 12th Avenue becomes West Street.]  NYC Route 18(i): From New England to Manhattan piers [South on New England Thruway (I-95) (to Connors Street exit to meet escort if required), to Bruckner Expressway (I-278), to Willis Avenue and Third Avenue exit on 135th Street, west on 135th Street Third Avenue, south on Third Avenue across 3rd Avenue Bridge to 129th Street, east on 129th Street to Second Avenue, south on Second Avenue to East 125th Street. Return route: From Manhattan Piers to upstate New York, Westchester County, and New England.  Reverse NYC Route 18(i) to 12th Avenue, north to West 57th Street, then east on West 57th Street to Amsterdam Avenue, north on Amsterdam Avenue to 125th Street, east to 1st Avenue, north on 1st Avenue to Willis Avenue Bridge, across Willis Avenue Bridge to Bruckner Blvd., Bruckner Blvd. to 138th Street entrance to Bruckner Expressway (I-278), east and north on Bruckner Expressway (I-278)	NYC Route 17(ii)E: From New Jersey, via George Washington Bridge, Lincoln or Holland Tunnels to lower east side (East River) piers [Utilize routes 17(ii)A through 17(ii)D, continue south on 12th Avenue or West Street, south on West Street to Battery Park Underpass (head room 12' 11"), enter Battery Park Underpass and exit on South Street, continue north on South Street and/or marginal street under elevated F.D.R. Drive to location of pier Return route: Proceed south on marginal street under elevated F.D.R. Drive and/or South Street to Battery Park Underpass, enter Battery Park Underpass and exit on West Street, proceed north on West Street and/or 12th Avenue, continue as per routes 17(ii)A through 17(ii)D to Lincoln and Holland Tunnels respectively, and, for George Washington Bridge, proceed north on 12th Avenue to 57th Street, east on 57th Street to Amsterdam Avenue, north on Amsterdam Avenue to 179th Street, west on 179th Street to George Washington Bridge.  Note: Rendezvous with escort if required. In area of 12th Street, 12th Avenue becomes West Street.]  NYC Route 18(i): From New England to Manhattan piers [South on New England Thruway (I-95) (to Connors Street exit to meet escort if required), to Bruckner Expressway (I-278), to Willis Avenue and Third Avenue exit on 135th Street, west on 135th Street Third Avenue, south on Second Avenue to East 125th Street. Return route: From Manhattan Piers to upstate New York, Westchester County, and New England.  Reverse NYC Route 18(i) to 12th Avenue, north to West 57th Street, then east on West 57th Street to Amsterdam Avenue, north on Amsterdam Avenue to 125th Street, east to 1st Avenue, north on 1st Avenue, north on Amsterdam Avenue, Bridge, across Willis Avenue Bridge to Bruckner Blvd., Bruckner Blvd. to 138th Street entrance to Bruckner Expressway (I-278).

	TABLE 79. – New York – Designated NRHM routes			
Desig- nation Date	Route Description	City	County	Designation(s) (A,B,I,P)
01/06/95	NYC Route 18(ii): From Westchester County or upstate New York to Manhattan piers [New York Thruway (I-87), south to Major Deegan Expressway (I-87), Major Deegan Expressway, (I-87) south to 138th Street exit, service road to Third Avenue, south on 3rd Avenue, across 3rd Avenue Bridge to east 129th Street, east on 129th Street to Second Avenue, south on Second Avenue to east 125th Street. Then, west on 125th Street to Amsterdam Avenue, south on Amsterdam Avenue to Cathedral Parkway (110th Street) east on 110th Street to Columbus Avenue, south on Columbus Avenue to west 57th Street, west on 57th Street to 11th Avenue, south on 11th Avenue to west 55th Street, west on west 55th Street to 12th Avenue north or south to pier location. For lower East River piers, continue south on 12th Avenue to West Street, south on West Street around Battery Park (do not use Battery Under-Pass) to South Street, north on marginal streets under the elevated F.D.R. Drive to location of pier.			A
	Return route: Reverse NYC Route 18(ii) to 12th Avenue, then north to West 57th Street, then east on west 57th Street to Amsterdam Avenue, north on Amsterdam Avenue to 125th Street, east on 125th Street to 1st Avenue, north on 1st Avenue to Willis Avenue Bridge, across Willis Avenue Bridge, Willis Avenue to Major Deegan Expressway (I-87), Major Deegan Expressway north to New York Thruway (I-87), then north to City line.			
	Note: Rendezvous with escort if required.]			

	TABLE 79. – New York – Designated NRHM routes		
Desig- nation Date	Route Description	City	County Designation(s) (A,B,I,P)
01/06/95	NYC Route 19: From New England, upper New York State and Westchester County to Staten Island Piers [NYC Route 19(i): South on New England Thruway (I-95) (to Connors Street exit to meet escort if required) to Bruckner Expressway (I-95) to Throgs Neck Expressway (I-295) via Throgs Neck Bridge to Clearview Expressway (I-295) to Long Island Expressway (I-495), west on Long Island Expressway (I-495) to Brooklyn Queens Expressway (I-278), west to Verrazano-Narrows Bridge (upper level) to Staten Island Expressway (I-278) to Bay Street exit for eastside piers, or west to Western Avenue, north to Richmond Terrace, then local streets to northside piers.		A

NYC Route 19(ii): New York State Thruway (I-87) south to Major Deegan Expressway (I-87) (exit into "service area" of Expressway, located between Westchester County line and east 233rd Street exit of the Expressway, to rendezvous with escort, if required) to Cross Bronx Expressway (I-95), east on Cross Bronx Expressway (I-95) to Throgs Neck Bridge, to Clearview Expressway (I-295) to Long Island Expressway (I-495), west to Brooklyn Queens Expressway (I-279), west to Verrazano-Narrows Bridge (upper level), to Staten Island Expressway (I-278), exit at Bay Street for eastside piers, or continue on Staten Island Expressway (I-278) to Western Avenue, north on western Avenue to Richmond Terrace, then local streets to northside piers.

Note: Reverse routing permitted. Rendezvous with escort if required. Explosives prohibited on Verrazano Bridge.]

TABLE 79. – New York – Designated NRHM routes

	TABLE 17 New York - Designated Nichtwitotics			
Desig- nation Date	Route Description	City	County	Designation(s) (A,B,I,P)
01/06/95	NYC Route 20: From New England, Westchester County and upstate New York to Brooklyn piers [NYC Route 20(i): South on New England Thruway (I-95) (to Connors Street exit to meet escort if required) to Bruckner Expressway (I-95) to Throgs Neck Expressway (I-295) via Throgs Neck Bridge to Expressway (I-495), west on Long Island Expressway (I-495) to Brooklyn Queens Expressway (I-278) west on Brooklyn Queens Expressway (I-278) to nearest exit to pier location. Route from nearest expressway exit to pier via local streets			A
	NYC Route 20(ii): From New York State Thruway (I-87), south to Major Deegan Expressway (I-87), (exit into "service area" of expressway, located between Westchester County line and east 233rd Street exit of the Expressway, to rendezvous with escort, if required) to Cross Bronx Expressway (I-95), east on Cross Bronx Expressway (I-95) to Throgs Neck Bridge, south to Clearview Expressway (I-295), to Long Island Expressway, west on Long Island Expressway (I-495) to Brooklyn Queens Expressway, west on Brooklyn Queens Expressway (I-278) to nearest exit to pier location, then via local streets to pier.			
	Note: Reverse routing permitted. Rendezvous with escort if required.]			

Desig- nation Date	Route Description	City	County	Designation(s) (A,B,I,P)
01/06/95	NYC Route 21: From Long Island (Nassau or Suffolk) to Brooklyn and Staten Island piers [Long Island Expressway (I-495) west to Brooklyn Queens Expressway (I-278), then west on Brooklyn Queens Expressway (I-278), then either:			A
	NYC Route 21(i)A: Continue to nearest exit for Brooklyn piers location			
	NYC Route 21(i)B: Continue west on Brooklyn Queens Expressway (I-278) to Verrazano Bridge (upper level), cross bridge to Staten Island Expressway (I-278), exit at Bay Street for Staten Island eastside piers (utilizing local streets), or continue west on Staten Island Expressway (I-278) to Western Avenue, north on Western Avenue to Richmond Terrace, then local streets for northside Staten Island piers.			
	Note: Reverse routing permitted. Rendezvous with escort if required. Explosives prohibited on Verrazano Bridge.]			
01/06/95	NYC Route 22: From Long Island (Nassau or Suffolk) to Manhattan piers [East on Long Island Expressway (I-495) to Clearview Expressway (I-295), north on Clearview Expressway (I-295) across Throgs Neck Bridge to Bruckner Expressway (I-278), west on Bruckner Expressway (I-278) continuing as per NYC route 18(i) and 18(ii) to Manhattan piers.			A
	Return routing: From Manhattan piers to Long Island. Use return route for 18(i) to Bruckner Expressway (I-278), east on Bruckner Expressway (I-278) to Throgs Neck Expressway (I-295) south on Throgs Neck Expressway (I-295), over Throgs Neck Bridge, south on Clearview Expressway (I-295) to Long Island Expressway (I-495), then east on Long Island Expressway (I-495) to Nassau and Suffolk Counties.			
	Note: Rendezvous with escort if required.]			

TABLE 79. – New York – Designated NRHM routes

	TABLE 79 New York - Designated INCHINI Toutes			
Desig- nation Date	Route Description	City	County	Designation(s) (A,B,I,P)
01/06/95	NYC Route 23(i): From New Jersey to Howland Hook Truck Terminal, Staten Island [NYC Route 23(i)A: From New Jersey via Bayonne Bridge Plaza via Willowbrook Expressway (State 440) south to Staten Island Expressway (I-278), north on Western Avenue, east to Howland Hook Terminal.			A
	NYC Route 23(i)B: From New Jersey via Outerbridge Crossing, north on West Shore Expressway (State 440) to Staten Island Expressway (I-278), west on Staten Island Expressway (I-278) to Western Avenue, north on Western Avenue, east to Howland Hook Terminal.			
	NYC Route 23(i)C: From New Jersey via Goethals Bridge to Staten Island Expressway (I-278) to Forest Avenue, north on Forest Avenue to Goethals Road North, west on Goethals Road North to Western Avenue, north on Western Avenue, then east to Howland Hook Terminal.			
	Note: Reverse routing permitted. Rendezvous with escort if required.]			
01/06/95	NYC Route 23(ii): From New England, upper New York State and Westchester County to Howland Hook Truck Terminal, Staten Island [Use NYC Routes 19(i) and 19(ii) except that entrance to Howland Hook Terminal is east from Western Avenue.			A
	Note: Reverse routing permitted. Rendezvous with escort if required. Explosives prohibited on Verrazano Bridge.]			

Desig- nation Date	Route Description	City	County	Designation(s) (A,B,I,P)
01/06/95	NYC Route 23(iii): From Nassau County and Suffolk County to Howland Hook Truck Terminal, Staten Island [West on Long Island Expressway (I-495) to Brooklyn Queens Expressway (I-278), then west on Brooklyn Queens Expressway (I-278) to Verrazano Bridge, cross upper level of Verrazano Bridge, then west on Staten Island Expressway (I-278) to Western Avenue, north on Western Avenue, then east to Howland Hook Terminal.			A
	Note: Reverse routing permitted. Rendezvous with escort if required. Explosives prohibited on Verrazano Bridge.]			
01/06/95	NYC Route 23(iv): From Airports to Howland Hook Truck Terminal, Staten Island [NYC Route 23(iv)A: From J. F. Kennedy Airport, north on Van Wyck Expressway (I-678) to Long Island Expressway (I-495), then west on Long Island Expressway continuing as per NYC Route 23(iii).			A
	NYC Route 23(iv)B: From LaGuardia Airport, south on 82nd Street to Astoria Blvd., west on Astoria Boulevard to Brooklyn Queens Expressway (I-278), then west on Brooklyn Queens Expressway (I-278), continuing as per NYC Route 23(iii).			
	Note: Reverse routing permitted. Rendezvous with escort if required. Explosives prohibited on Verrazano Bridge.]			

Desig- nation Date	Route Description	City	County	Designation(s) (A,B,I,P)
01/06/95	NYC Route 24: Truck and Railroad Terminal in Bushwick area, Brooklyn and Maspeth area, Queens [Utilize NYC Routes 3(i) or 3(ii) from New Jersey, NYC Routes 4(i) or 4(ii) from upstate New York, New England or Westchester County, C-3 Island Expressway (I-495), then Long Island Expressway (I-495) to Grand Avenue exit (westbound) or Maurice Ave. exit (eastbound), then to Grand Avenue (and Grand Street), east or west as required.			A
	Note: Reverse routing permitted. Rendezvous with escort if required.]			

Desig- nation Date	Route Description	City	County	Designation(s) (A,B,I,P)
01/06/95	NYC Route 25: Alternate hazmat routes in lieu of the Throgs Neck Bridge [For vehicles not carrying explosives, alternate routes utilizing the Whitestone Bridge or the Triboro Bridge may be used in lieu of the Throgs Neck Bridge specified in NYC Routes 4(ii), 7(i), 9(ii), 12(i), 13(ii), 19(ii), and 20(ii), as follows:			A
	NYC Route 25(i): Cross Bronx Expressway (I-95) to Hutchinson River Parkway, south on Hutchinson River Parkway over Whitestone Bridge, and continue south on Whitestone Expressway (I-678) - THEN either:  NYC Route 25(i)A: to Astoria Blvd., west on Astoria Blvd. to 82nd Street, north on 82nd Street to LaGuardia Airport.  NYC Route 25(i)B: to Van Wyck Expressway (I-678), south on Van Wyck Express way (I-676) to J.F. Kennedy Airport.  NYC Route 25(i)C: to Van Wyck Expressway (I-678), south to Long Island Expressway (I-495), west on Long Island Expressway (I-278) to Brooklyn Queens Expressway (I-278), west on Brooklyn Queens Expressway (I-278) to Brooklyn or Staten Island piers as per NYC Routes (19) or (20).  NYC Route 25(ii): South on Major Deegan Expressway (I-87) from Cross Bronx Expressway or Upstate New York, to Triboro Bridge, across Triboro Bridge to Queens, exit and proceed east on Astoria Blvd THEN either:  NYC Route 25(ii)A: to 82nd Street, north on 82nd Street to LaGuardia Airport.  NYC Route 25(ii)B: to Brooklyn Queens Expressway (I-278), west on Brooklyn Queens Expressway (I-278) to Long Island Expressway (I-495) to Van Wyck Expressway (I-678), south on Van Wyck Expressway (I-678) to J.F.K. Airport.  NYC Route 25(ii)C: to Brooklyn Queens Expressway (I-278), west on Brooklyn Queens Expressway (I-278) to Brooklyn Queens Expressway (I-678), south on Van Wyck Expressway (I-678), west on Brooklyn Queens Expressway (I-678) to J.F.K. Airport.			
	Note: Reverse routing permitted. Rendezvous with escort if required.]			

Phone:

Fax:

#### TABLE 80. - State: North Carolina

NC State Hwy. Patrol FMCSA: NC FMCSA Field Office **State Agency:** 

Herbert G. Tucker, Jr. NC Motor Carrier Division Administrator POC: **FMCSA POC:** 

Address: 1142 Southeast Maynard Rd. Address: 310 Bern Ave., Suite 468 Raleigh, NC 27601

Cary, NC 27511

Phone: (919) 319-1523 (919) 856-4378 Phone: (919) 319-1534 (919) 856-4369 Fax: Fax:

Web Address: www.nccrimecontrol.org/SHP

No designated or restricted routes as of 03/30/2015

#### TABLE 81. - State: North Dakota

**State Agency:** ND Highway Patrol FMCSA: ND FMCSA Field Office

POC: Col. James Prochniak **FMCSA POC:** ND Motor Carrier Division Administrator

Address: 600 East Blvd. Ave., Dept 504 Address: 1471 Interstate Loop

Bismarck, ND 58505 Bismarck, ND 58503 Phone: (701) 328-2455 Phone: (701) 250-4346 (701) 328-1717 (701) 250-4389 Fax: Fax:

www.nd.gov/ndhp/ Web Address:

No designated or restricted routes as of 03/30/2015

## TABLE 82. – State: Ohio

Public Utilities Comm. of OH FMCSA: OH FMCSA Field Office **State Agency:** 

Dan Fisher OH Motor Carrier Division Administrator **FMCSA POC:** 

POC: 180 East Broad St. 200 N. High St., Address:

Columbus, OH 43215 Room 609 Address:

(614) 752-7991 Columbus, OH 43215

(614) 728-2133 (614) 280-5657

Phone: (614) 280-6875

0

Web Address: Fax:

www.puco.ohio.gov/puco/

#### TABLE 83. – Ohio – Restricted HM routes

Designation Route Route Description Conder	City	Restriction(s) (0,1,2,3,4,5,6,7,8,9,i)
--	------	--

07/01/96 Α Any other highway or state or local road not otherwise designated

for the transportation of hazardous materials by the routing

designation [in Northeastern Ohio]

	TABLE 83. – Ohio – Restricted HM routes					
Designation Date	Route Order	Route Description	City	Restriction(s) (0,1,2,3,4,5,6,7,8,9,i)		
11/03/86	В	City of Lorain [Hazardous materials transportation in the City of Lorain is prohibited where there is neither a point of origin or destination within the City on the following routes: State Route 57, State Route 611, State Route 58, US Route 6, and any city streets.]	Lorain	0		
05/04/92	C	City of Cleveland [City Streets] [Hazardous materials transportation in the City of Cleveland is prohibited where there is neither a point of origin nor delivery point with the City unless the point of origin or delivery is within one mile of the City limits and the use of the city streets is the safest and most direct route and the shortest distance of travel. Downtown streets are restricted from hazmat transportation between 7 AM and 6PM daily, except on the weekend. When city streets are to be used, the transporter must use interstate highways to a point as close as possible to the destination.]	Cleveland	0		
10/14/93	D	City of Cambridge [Hazardous materials transportation in the City of Cambridge is prohibited where there is neither a point of origin or destination within the City on the following routes: US Route 40, US Route 22, State Route 209, and any City streets.]	Cambridge	0		
07/01/96	E1	Interstate 90 from Interstate 271 [in Lake County] to Interstate 80/90 [in Lorain County]	Lorain	0		
07/01/96	E2A	Interstate 71 from Interstate 80 to Interstate 90 [in Cuyahoga County]		0		
07/01/96	E2B	Interstate 490 from Interstate 90 to Interstate 77 [in Cuyahoga County]		0		
07/01/96	E2C	Interstate 77 from Interstate 80 to Interstate 90 [in Cuyahoga County]		0		
07/01/96	E2D	State 2 from State 44 to Interstate 90 [in Lake County]		0		
07/01/96	E3D	State 44 from State 2 to Interstate 90 [in Lake County]		0		
07/01/96	F	Interstate 480 from Interstate 271 to Interstate 480N [in Cuyahoga County] - Cleveland	Cleveland	0		

TABLE 84. – Ohio – Designated HRCQ/RAM routes					
Desig- nation Date	Route Order	Route Description	City	Designation(s) (A,B,I,P)	
09/09/88	A	State-Wide [Preferred routes for high route controlled quantities of radioactive materials (HRCQ of RAM) are, "Interstate System highways, including interstate system bypasses or Interstate System beltways" as per 49 CFR Part 397]		Р	

# TABLE 85. – Ohio – Designated NRHM routes

Desig- nation Date	Route Order	Route Description	City	Designation(s) (A,B,I,P)
04/06/85	Al	Interstate 270 [Columbus Outerbelt] [Shipments which do not have the destination within the City of Columbus, but as a throughway.]	Columbus	A
04/06/85	A2A	Broad St. [inside Interstate 270] [Only for the delivery of NRHM within the City of Columbus]	Columbus	A
04/06/85	A2B	Interstate 70 [inside Interstate 270] [Only for the delivery of NRHM within the City of Columbus]	Columbus	A
04/06/85	A2C	State 33 [inside Interstate 270] [Only for the delivery of NRHM within the City of Columbus]	Columbus	A
04/06/85	A2D	State 161 [inside Interstate 270] [Only for the delivery of NRHM within the City of Columbus]	Columbus	A
04/06/85	A2E	High St. [inside Interstate 270] [Only for the delivery of NRHM within the City of Columbus]	Columbus	A
04/06/85	A2F	Interstate 71 [inside Interstate 270] [Only for the delivery of NRHM within the City of Columbus]	Columbus	A
04/06/85	A3B-1.0	Interstate 670 from Interstate 70 to Interstate 270 [Only for the delivery of NRHM within the City of Columbus]	Columbus	A
04/06/85	A3B-2.0	State 315 [inside Interstate 270] [Only for the delivery of NRHM within the City of Columbus]	Columbus	A
10/14/93	B1	Interstate 70 [in the City of Cambridge] [For hazardous material shipments which have neither a point of origin or destination within the City of Cambridge.]	Cambridge	A

TABLE 85 -	Ohio -	Designated	NRHM routes
INDLE US.	Onio	Dosignatou	TARGETAL LOUIS

Desig- nation Date	Route Order	Route Description	City	Designation(s) (A,B,I,P)
10/14/93	B2	State 209 [Southgate Parkway in the City of Cambridge] [for destination within City only]	Cambridge	A
10/14/93	В3А	US 40 [Wheeling Ave. in the City of Cambridge] [for destination within City only]	Cambridge	A
10/14/93	В3В	US 22 [Wheeling Ave. in the City of Cambridge] [for destination within City only]	Cambridge	A
10/14/93	B4A-1.0	County 35 [Old 21/Clark/Byesville Rd. in the City of Cambridge] [for destination within City only]	Cambridge	A
10/14/93	B4A-2.0	Interstate 77 [in the City of Cambridge] [For hazardous material shipments which have neither a point of origin or destination within the City of Cambridge.]	Cambridge	A
10/14/93	B4B	North Second St. [in the City of Cambridge] [for destination within City only]	Cambridge	A
10/14/93	B5B-1.0	Steubenville Ave. [in the City of Cambridge] [for destination within City only]	Cambridge	A
11/03/86	C1	US 6 [in the city limits of Lorain] [for destination within City only]	Lorain	A
11/03/86	C2A	State 611 [in the city limits of Lorain] [for destination within City only]	Lorain	A
11/03/86	C2B	State 58 [in the city limits of Lorain] [for destination within City only]	Lorain	A
11/03/86	C2C	State 57 [in the city limits of Lorain] [for destination within City only]	Lorain	A
11/03/86	C3B-1.0	Cooper Foster Park Rd. [in the City of Lorain] [for destination within City only]	Lorain	A
11/03/86	C4B-1.0	Middle Ridge Rd. [in the City of Lorain] [for destination within City only]	Lorain	A
11/03/86	C5B-1.0	State 2 [in the City of Lorain] [For hazardous material shipments which have neither a point of origin nor destination within the City of Lorain.]	Lorain	A

		TABLE 85 Ohio - Designated NRHM routes		
Desig- nation Date	Route Order	Route Description	City	Designation(s) (A,B,I,P)
11/03/86	C5B-1.0	Interstate 90/State Route 2 [around the City of Lorain] [For hazardous material shipments which have neither a point of origin or destination within the City of Lorain.]	Lorain	A
07/01/96	Dl	Interstate 80 [and I80/I90 Ohio Turnpike] from Gate 13 [in Portage County] to Lorain/Erie County Line		A
07/01/96	D2	Interstate 480 from Interstate 80 [Gate 13 in Portage County] to Interstate 271 [in Summit County]		A
07/01/96	D2A	Interstate 480N from Interstate 271 to Interstate 480 [in Cuyahoga County]		A
07/01/96	D2B	Interstate 71 from Interstate 80 [in Cuyahoga County] to Interstate 271 [in Summit County]		A
07/01/96	D2C	Interstate 77 from Interstate 80 [in Cuyahoga County] to Interstate 271 [in Summit County]		A
07/01/96	D3A	Interstate 480 from Interstate 480N [in Cuyahoga County] to Interstate 80 [in Lorain County] – Cleveland	Cleveland	A
07/01/96	D3B	Interstate 271 from Interstate 90 [in Lake County] to Interstate 71 [in Medina County] - Northeastern Ohio		A
07/01/96	D4B	Interstate 90 from Lake/Ashtabula county line to Interstate 271 [in Lake County]		A
01/29/90	D4B-1.0	Bedford from Erieway Facility [at 33 Industry Drive] [Proceed on Industry Dr, turn right on Northfield Rd, turn left on Alexander Rd., to I271 access road. Alternatively, from Northfield Rd, turn right on Forbes Rd, turn right on Broadway Rd. to I-271.]	Bedford	A
11/01/94	E1	US 20 [Center Ridge Rd. in the City of Westlake]	Westlake	A,B
11/01/94	E2A	State 252 [Columbia Rd. in the City of Westlake]	Westlake	A,B
11/01/94	E3A-1.0	State 254 [Detroit Rd. in the City of Westlake]	Westlake	A,B
11/01/94	E3A-2.0	Interstate 90	Westlake	A

[in the City of Westlake]

# TABLE 86. - State: Oklahoma

State Agency: OK DOT FMCSA: OK FMCSA Field Office

POC: Harold Smart FMCSA POC: OK Motor Carrier Division Administrator Address: 300 N. Meridian

200 NE 21st St Address: 300 N. Meridian Oklahoma City, OK 73105 Suite 106 North

Oklahoma City, OK 73107

 Fax:
 (405) 521-2865
 Phone:
 (405) 605-6047

 Web Address:
 www.okladot.state.ok.us/
 Fax:
 (405) 605-6176

Phone:

(405) 521-2861

# Table 87. – Oklahoma – Restricted HM routes

Desig- nation Date	Route Order	Route Description	Restriction(s) (0,1,2,3,4,5,6,7,8,9,i)
07/29/97	A	Oklahoma City and Tulsa [Carriers transporting hazardous material cargo should avoid traveling through large metropolitan areas during times of the day when congestion is expected. These carriers should also avoid construction zones when possible. Construction information can be accessed by calling the OK Department of Transportation at (405) 521-2554.]	0
07/29/97	В	Interstate 40 [in Oklahoma City] from Interstate 44 to Interstate 35 is banned.	0

# TABLE 88. – Oklahoma – Designated NRHM routes

Desig- nation Date	Route Order	Route Description	Desig-nation(s) (A,B,I,P)
07/29/97	A	All Interstates [All hazardous material shipments moving through Oklahoma should remain on Interstate routes, when possible.]	A
07/29/97	<b>B</b> 1	Interstate 44 [Southwest of Oklahoma City] from Interstate 40 to Interstate 240 [Use to bypass section of I-40 running through downtown Oklahoma City]	A
07/29/97	B2	Interstate 240 [South of Oklahoma City] from Interstate 44 to Interstate 40 [Southeast of Oklahoma City] [Use to bypass section of I-40 running through downtown Oklahoma City]	A
07/29/97	С	Interstate 244 [Tulsa] from Interstate 44 [West of Tulsa] to Interstate 44 [East of Tulsa] [Use to bypass downtown Tulsa]	A

# TABLE 89. - State: Oregon

**State Agency:** OR DOT FMCSA: OR FMCSA Field Office

POC: Jess Brown **FMCSA POC:** OR Motor Carrier Division Administrator

550 Capitol Street NE Address: Address: The Equitable Center

Salem, OR 97301 530 Center Street NE, Suite 440

Salem, OR 97301

Phone: (503) 378-6336 Fax: (503) 378-3567 Phone: (503) 399-5775 Web Address: www.oregon.gov/odot/Pages/index.aspx Fax: (503) 316-2580

# TABLE 90. – Oregon – Restricted HM routes

Desig- nation Date	Route Order	Route Description	City	County	Restriction(s) (0,1,2,3,4,5,6,7,8,9,i)
11/01/94	A	US 26 from Interstate 405 to State 217 [includes Vista Ridge Tunnel]	Portland	Multnomah	0
		Restrictions apply to any quantity of hazardous material required to be marked or placarded in accordance with 49 CFR 177.823.			
11/01/94	В	Arrowhead Truck Plaza on Route 331 [at the MP 216 Interstate 84 interchange 4 miles east of Pendleton (on tribal land)] overnight parking prohibited.		Umatilla	1,7
11/01/94	C	Wildhorse Casino parking lot on Route 331 [at the MP 216 Interstate 84 interchange 4 miles east of Pendleton adjacent to the Arrowhead Truck Plaza (on tribal land)] prohibits parking of all classes of hazardous material in the casino parking lot		Umatilla	0

# TABLE 91. – Oregon – Designated NRHM routes

Desig- nation Date	Route Order	Route Description	City	County	Designation(s) (A,B,I,P)
01/01/00	A	Kittridge Ave. Overpass [Portland] from US 30 [NW St. Helens Ave.] to NW Front Ave. and the Northwest Portland Industrial Area	Portland	Multnomah	A

#### TABLE 92. - State: Pennsylvania

**State Agency:** PA DOT FMCSA: PA FMCSA Field Office

PA Motor Carrier Division Administrator POC: Kenneth Thornton POC:

Address: Chief Motor Carrier Division 215 Limekiln Road, Suite 200 Address: New Cumberland, PA 17070 P.O. Box 8210

> Harrisburg, PA 17105 Phone: (717) 614-4060 (717) 614-4066

Phone: (717) 787-0459 Fax: Fax: (717) 787-7839 Web Address: www.dot.state.pa.us/

State agency is responsible for all HM routes listed in Table 94, except for those routes on the Pennsylvania Turnpike.

#### TABLE 93. - State: Pennsylvania

PA Turnpike Commission PA FMCSA Field Office **State Agency: FMCSA:** 

PA Motor Carrier Division Administrator POC: Kenneth Slippey POC:

Address: P.O. Box 67676 Address: 215 Limekiln Road, Suite 200

Harrisburg, PA 17106 New Cumberland, PA 17070

Phone: (717) 939-9551 Phone: (717) 614-4060 Web Address: (717) 614-4066 www.paturnpike.com/ Fax:

State agency is only responsible for HM routes listed in Table 94on the Pennsylvania Turnpike.

#### TABLE 94. – Pennsylvania – Restricted HM routes

Desig- nation Date	Route Order	Route Description	City	County	Restriction(s) (0,1,2,3,4, 5,6,7,8,9,i)
01/01/50	A	Liberty Tunnel [in Allegheny County] from Carson St. to Saw Mill Run Blvd.		Allegheny	1,2,3,4,5,6
		[(1) Explosives 1.1 to 1.6, (2) Blasting Agents, (3) Flammable Gas, (4) Flammable, (5) Flammable Solids, and (6) Flammable Solid W. prohibited.]			
01/01/58	В	Interstate 376 [Fort Pitt Tunnels in Pittsburgh]	Pittsburgh		1,2,3,4,5,6
		[(1) Explosives 1.1 to 1.6, (2) Blasting Agents, (3)			

Flammable Gas, (4) Flammable, (5) Flammable Solids,

and (6) Flammable Solid W. prohibited.]

	TABLE 94. – Pennsylvania – Restricted HM routes						
Desig- nation Date	Route Order	Route Description	City	County	Restriction(s) (0,1,2,3,4, 5,6,7,8,9,i)		
01/01/52	С	Interstate 376 [Squirrel Hill Tunnels in Pittsburgh] from Exit 8 to Exit 9	Pittsburgh		1,2,3,4,5,6		
		[(1) Explosives 1.1 to 1.6, (2) Blasting Agents, (3) Flammable Gas, (4) Flammable, (5) Flammable Solids, and (6) Flammable Solid W. prohibited.]					
07/22/89	D	US 30 [West - Descending Laurel Mountain in Somerset/ Westmoreland Counties] [Descending Laurel Mountain into the Village of Laughlintown (to protect Ligonier Municipal Reservoir).		Somerset and Westmoreland	0		
		The "recommended" alternate route is south on US 219 to I-76 (PA Turnpike), west on I-76 to New Stanton.]					
01/01/40	Е	Interstate 70/76 [Allegheny Tunnel - Somerset County] from Exit 110 to Exit 146		Somerset	1,2,3,4,5,6,7,8,i		
		[Effective July 16, 2000: All Table 1 materials and Explosives are still prohibited. Table 2 materials (except explosives) permitted for non-bulk packages (those placards that do not require four-digit codes)]					
		For additional information, visit the Pennsylvania Turnpike website: www.paturnpike.com/trucking/placard.aspx#top					
01/01/40	F	Interstate 76 [Tuscarora Tunnel - Franklin/ Huntingdon Counties] from Exit 180 to Exit 189		Franklin and Huntingdon	1,2,3,4,5,6,7,8,i		
		[Effective July 16, 2000: All Table 1 materials and Explosives are still prohibited. Table 2 materials (except explosives) permitted for non-bulk packages (those placards that do not require four-digit codes)]					
		For additional information, visit the Pennsylvania Turnpike website: <a href="https://www.paturnpike.com/trucking/placard.aspx#top">www.paturnpike.com/trucking/placard.aspx#top</a>					

	TABLE 94. – Pennsylvania – Restricted HM routes					
Desig- nation Date	Route Order	Route Description	City	County	Restriction(s) (0,1,2,3,4, 5,6,7,8,9,i)	
01/01/40	G	Interstate 76 [Blue Mountain Tunnel and Kittatinny Tunnel - Franklin County] from Exit 189 to Exit 201		Franklin	1,2,3,4,5,6,7,8,i	
		[Effective July 16, 2000: All Table 1 materials and Explosives are still prohibited. Table 2 materials (except explosives) permitted for non-bulk packages (those placards that do not require four-digit codes)]				
		For additional information, visit the Pennsylvania Turnpike website: www.paturnpike.com/trucking/placard.aspx#top				
09/15/93	Н	US 11 [Cumberland County] from the intersection of Allen Rd. and SR 465 (at Segment 0360/Offset 2119) to Interstate 76/PA Turnpike (at Segment 0510/Offset 0000)		Cumberland	0	
09/15/93	I	SR 74 [Cumberland County] from Fairfield St. (at Segment 0170/Offset 0000) to N. College St. (at Segment 0210/Offset 0000)		Cumberland	0	
09/15/93	J	SR 641 [Cumberland County] from Interstate 81 (at Segment 0440/Offset 3196) to N. College St. (at Segment 0470/Offset 0000)		Cumberland	0	
09/15/93	K	SR 34 [Cumberland County] from Noble Blvd./Lamberton Middle School (at Segment 0270/Offset 0000) to Carlisle Springs Rd./ N. Hanover St. split (at Segment 0300/Offset 0000)		Cumberland	0	
11/03/94	L	SR 3009/River Rd. [Dauphin County] (at Segment 0210/Offset 0720) to Country Club Rd. (at Segment 0221/Offset 1382) just before SR 443		Dauphin	0	
09/09/93	M	SR 39 [Dauphin County] from Terrace Dr. (at Segment 0030/Offset 0000) to SR 81 (at Segment 0210/Offset 0000) just past the Travel Center of America Truck Stops"		Dauphin	0	
09/09/93	N	US 22 [Dauphin County] from SR 39 (at Segment 0420/Offset 0000) to Interstate 83 (at Segment 0571/Offset 0000)		Dauphin	0	

TABLE 94. – Pennsylvania – Restricted HM routes						
Desig- nation Date	Route Order	Route Description	City	County	Restriction(s) (0,1,2,3,4, 5,6,7,8,9,i)	
03/21/94	0	SR 4020 [Lancaster County] from Esbenshade Rd./ SR 230 (at Segment 0010/Offset 0000) to Mcgovernville Rd./Route 741 (at Segment 0130/Offset 0000)		Lancaster	0	
01/01/65	P	Interstate 476 [Northeast Extension of PA Turnpike at Lehigh Tunnel] from Exit 56 to Exit 74		Carbon and Lehigh	1,2,3,4,5,6,7,8,i	
		[Effective July 16, 2000: All Table 1 materials and Explosives are still prohibited. Table 2 materials (except explosives) permitted for non-bulk packages (those placards that do not require four-digit codes)]				
		For additional information, visit the Pennsylvania Turnpike website: <a href="https://www.paturnpike.com/trucking/placard.aspx#top">www.paturnpike.com/trucking/placard.aspx#top</a>				

# TABLE 95. - State: Rhode Island

State Agency:	RI Dept. of Environmental Management	FMCSA:	RI FMCSA Field Office
POC:	Mark Dennen	FMCSA POC:	RI Motor Carrier Division Administrator
Address:	Office of Waste Mgt.	Address:	20 Risho Avenue, Suite E
	235 Promenade Street		East Providence, RI 02914
	Providence, RI 02908	Phone:	(401) 431-6010
Phone:	(401) 222-2797 ext. 7112	Fax:	(401) 431-6019
Fax:	(401) 222-3812		
Web Address:	www.dem.ri.gov/		

# $TABLE\ 96.-\underline{Rhode\ Island-Restricted\ HM\ routes}$

Desig- nation Date	Route Order	Route Description	Restriction(s) (0,1,2,3,4,5,6,7,8,9,i)
07/18/84	A1	Old Plainfield Pike [in Foster & Scituate] from Route 102 to Route 12 [Scituate]	0
07/18/84	A2A	Route 12 [in Scituate and Cranston] from Route 14 [Scituate] to Route 116 [Scituate]	0
07/18/84	A3A	Route 116 [in Scituate & Smithfield] from Scituate Ave. [Scituate] to Snake Hill Rd. [Smithfield]	0

	TABLE 96. – Rhode Island – Restricted HM routes					
Desig- nation Date	Route Order	Route Description	Restriction(s) (0,1,2,3,4,5,6,7,8,9,i)			
07/18/84	A3A-1.0	Route 102 [in Scituate and Foster] from Route 94 [Foster] to Snake Hill Road [Glocester]	0			
07/18/84	A4A-1.0	Route 94 [in Foster] from Route 101 to Route 102 [Scituate]	0			
07/18/84	A4A-1.0-A	Route 14 [in Scituate] from Route 102 to Route 116	0			
07/18/84	A5A-1.0	Route 101 [in Foster, Glocester, and Scituate] from Route 94 [Foster] to Route 6 [Scituate]	0			
07/18/84	A5A-1.0-A	Central Pike [in Scituate and Foster] from Route 94 [Foster] to Route 102 [Scituate]	0			
07/18/84	718/84 A5A-1.0-B Route 6 [in Scituate, Johnston, & Foster] from Route 94 [Foster] to Hopkins Avenue [Johnson]		0			
07/18/84	A6A-1.0-B1	Danielson Pike [in Scituate] from Route 6 to Route 6	0			
07/18/84	A6A-1.0-C	6A-1.0-C Rocky Hill Road & Peeptoad Road [in Scituate] from Route 101 to Route 116 [Sawmill Road]				
07/18/84	В	Route 295 [in Smithfield and Lincoln] from Exit 8 [Douglas Pike - Smithfield] to Exit 9 [Route 146 - Lincoln]				
07/18/84	C	Reservoir Road [in its entirety in Smithfield and North Smithfield]	0			
07/18/84	D	Route 120 [in Cumberland] from Mendon Road to Massachusetts	0			
07/18/84	Е	Reservoir Road [in Cumberland] from Route 114 to Massachusetts	0			
07/18/84	F	North Main Road [in Jamestown] from Route 138 to East Shore Road	0			
07/18/84	G1	Bliss Mine Road [in its entirety in Newport & Middletown]	0			
07/18/84	G2	Miantonami Avc. [in Middletown] from Bliss Mine Road to Valley Road	0			
07/18/84	G3A	Valley Road [in Middletown] from Miantonami Avenue to Route 138	0			
07/18/84	G4A	Aquidneck Ave [in Middletown] from Wave Avenue to Valley Road	0			
07/18/84	G5A	Wave Avenue [in its entirety in Middletown]	0			
07/18/84	H1	Serpentine Road [in its entirety in Warren]	0			
07/18/84	H2A	School House Road [in Warren] from Birch Swamp Road to Long Lane	0			

#### TABLE 96. – Rhode Island – Restricted HM routes Desig-Route Restriction(s) Route Description nation Order (0,1,2,3,4,5,6,7,8,9,i)Date 07/18/84 11 Burchard Road [in its entirety in Little Compton] 0 0 07/18/84 **I**2 Peckham Road [in Little Compton] from Route 77 to Burchard Road **I**3 Route 77 [in Little Compton and Tiverton] from Peckham Road [Little 0 07/18/84 Compton to Route 179 [Tiverton] 0 07/18/84 **I**4 Neck Road [in its entirety in Tiverton]

# TABLE 97. - State: South Carolina

State Agency: No Agency Designated FMCSA: SC FMCSA Field Office

POC: FMCSA POC: SC Motor Carrier Division Administrator

Address: 1835 Assembly St., Suite 1253

Phone: Columbia, SC 29201

Fax: Phone: (803) 765-5414
Fax: (803) 765-5413

No designated or restricted routes as of 03/30/2015

# TABLE 98. - State: South Dakota

State Agency: Motor Carrier Services FMCSA SD FMCSA Field Office

POC: FMCSA POC: SD Motor Carrier Division Administrator

Address: 118 West Capitol Ave. Address: 1410 E. Highway 14

Pierre. SD 57501 Suite B

Phone: (605) 773-4578 Pierre, SD 57501

 Fax:
 (605) 773-7144
 Phone:
 (605) 224-8202

 Web Address:
 dps.sd.gov/enforcement/highway patrol/defa
 Fax:
 (605) 224-1766

ult.aspx

No designated or restricted routes as of 03/30/2015

TABLE 99. – South Dakota - Badlands	s National Pa	ark
-------------------------------------	---------------	-----

NPS: Badlands National Park, NPS FMCSA: SD FMCSA Field Office

NPS POC: Park Superintendent FMCSA POC: SD Motor Carrier Division Administrator

25216 Ben Reifel Road Address: 1410 E. Highway 14, Suite B

P.O. Box 6 Pierre, SD 57501

Interior, SD 57750 **Phone:** (605) 224-8202 **Phone:** (605) 433-5361 **Fax:** (605) 224-1766

Address:

Web Address:

Phone: (605) 433-5361 Fax: (605) 224-1766
Fax: (605) 433-5404

www.nps.gov/badl/index.htm

TABLE 100. – South Dakota (Badlands National Park) – Restricted HM routes

Desig- nation Date	Route Order	Route Description	Restriction(s) (0,1,2,3,4,5,6,7,8,9,i)
01/17/97 A		Badlands National Park Park road between the Northeast Entrance to the Interior (Entrance [Northeast Entrance/SD-240 to the intersection with SD-377 to SD-377/Interior Entrance]	)
		[This route is under the jurisdiction of the U.S. National Park Service, not the State of South Dakota. For additional information, contact the Badlands National Park at (605) 433-5361.]	

POC:

Fax:

Web Address:

www.tdot.state.tn.us/

#### TABLE 101. - State: Tennessee **State Agency:** TN DOT FMCSA: TN FMCSA Field Office Alan Durham **FMCSA POC:** TN Motor Carrier Division Administrator James K. Polk Bldg. Address: Address: 640 Grassmere Park 505 Deaderick St., Suite 400 Suite 111 Nashville, TN 37243 Nashville, TN 37211 Phone: (615) 741-2848/(615) 741-5616 Phone: (615) 781-5781 (615) 741-2508 (615) 781-5780 Fax:

# TABLE 102. – Tennessee – Restricted HM routes

Desig- nation Date	Route Order	Route Description	Restriction(s) (0,1,2,3,4,5,6,7,8,9,i)
05/15/87	A	Interstate 40 [Through City of Knoxville] from Exit 385 [intersection with I-75/I-640 west of Knoxville] to Exit 393 [intersection with I-640 east of Knoxville]	0
		[Prohibition does not apply to hazardous material shipments originating at or destined to the City of Knoxville and to service points of US 129 in Blount County as verified by appropriate shipping papers, or shipments to be interlined with other carriers or to be transferred to other vehicles of the same carrier at facilities in these areas, or to vehicles which need emergency repair or warranty work performed at authorized dealers in these areas.]	
10/18/96	В	Cumberland Gap Tunnel [US 25E / State Route 32] [Trucks that display a hazardous material placard are required to stop at the Cumberland Gap Tunnel inspection lanes. After stopping in the lane, a CGTA operator requests information from the driver such as Trucking Company name and address, DOT #, Truck license #, Truck Order # or bill of lading, origin and destination of goods, and driver's name and signature. The operator then performs a walk around inspection of the truck and looks for possible hazardous material leaks. Trucks transporting Class 1 Explosives are prohibited and are turned around at the tunnel. For further information, contact John R. Burke (cgta@vaughnmelton.com) at 606-248-0996.]	1

# TABLE 103. – Tennessee – Designated HRCQ/RAM routes

Desig- nation Date	Route Order	Route Description	Designation(s) (A,B,I,P)
08/03/88	A	Interstate 640/I-75 from Interstate 40 [exit 385 West of Knoxville] to Interstate 40 [exit 393 East of Knoxville] [In lieu of I-40 in the Knoxville area].	P

# TABLE 104. – State: Texas

**State Agency:** TX Dept. Public Safety FMCSA: TX FMCSA Field Office

TX Motor Carrier Division Administrator Josh Verastique FMCSA POC:

POC: P O Box 4087 Address: 903 San Jacinto Blvd., Suite 101

Austin, TX 78701

Austin, Texas 78773-0001 **Phone:** (512) 416-3122 (512) 916-5440

Phone: Web Address: www.txdot.gov/ (512) 916-5482 Fax:

Address:

# TABLE 105. - Texas - Restricted HM routes

Desig- nation Date	Route Order	Route Description	City	County	Restriction(s) (0,1,2,3,4,5,6,7,8,9,i)
12/12/97	A	International Bridges I & II [Laredo]	Laredo	Webb	0
06/28/01	B1	Interstate 35 [Bexar County] from the IH 35/IH 10 interchange to the IH 10/IH 35/US 90 interchange	San Antonio	Bexar	0
06/28/01	B2A	Interstate 10 [Bexar County] from the Fredericksburg/ Woodlawn interchange to the IH 10/IH 35 interchange	San Antonio	Bexar	0
06/28/01	B2B	Interstate 35 [Bexar County] from IH 35/IH 37/US 281 interchange to IH 10/IH 35 interchange	San Antonio	Bexar	0
06/28/01	В3В	Interstate 37 [Bexar County] from the IH 35/IH 37/US 281 interchange to the IH 37/Durango St. interchange	San Antonio	Bexar	0
03/04/70	C1	Holcombe Boulevard [Houston] from Main St. to South Braeswood Boulevard	Houston	Harris	0
03/04/70	C2	South Braeswood Boulevard [Houston] from Holcombe Boulevard to Cambridge St.	Houston	Harris	0
03/04/70	C3	Cambridge St. [Houston] from South Braeswood Boulevard to Main St.	Houston	Harris	0
03/04/70	C4	Main St. [Houston] from Cambridge St. to Holcombe Boulevard	Houston	Harris	0
03/04/70	D1	Interstate 45 [Houston] from Franklin St. to US 59	Houston	Harris	0
03/04/70	D2	US 59 [Houston] from Interstate 45 to Buffalo Bayou	Houston	Harris	0

		TABLE 105. – Texas – Restricted H	M routes		
Desig- nation Date	Route Order	Route Description	City	County	Restriction(s) (0,1,2,3,4,5,6,7,8,9,i)
10/13/83	E1	Interstate 45 [Galveston, Galveston County] from State 342 to West City Limits	Galveston	Galveston	0
		[During a 30-hour hurricane warning only. See City of Galveston code for more information.]			
10/13/83	E2	State 342 (61st. St.) [Galveston, Galveston County] from Broadway Ave. to Seawall Blvd.	Galveston	Galveston	0
		[During a 30-hour hurricane warning only. See City of Galveston code for more information.]			
10/13/83	F	North of Church St. [Galveston, Galveston County] from 14th Street to 2nd Street	Galveston	Galveston	0
		[See City of Galveston code for special restrictions/more information.]			
01/25/84	G	Transportation of hazardous materials in vehicles bearing placards required by the U.S. Department of Transportation is prohibited for all tunnel delivery areas within the city of Dallas.	Dallas	Dallas	0
01/25/84	HI	Interstate 30 (East RL Thornton Freeway) [Dallas] from Interstate 35 E to Malcolm X Blvd. Overpass	Dallas	Dallas	0
01/25/84	H2A	Interstate 45 Elevated (Julius Schepps Freeway) [Dallas] from Lamar Underpass to Bryan St. Underpass [No operator of a motor vehicle transporting hazardous material scheduled for delivery to or from a Dallas Terminal shall transport those materials on any street or highway, or segment of a street or public highway designated as "Prohibited Hazardous Materials Area"]	Dallas	Dallas	0
01/25/84	H3A-1.0	Interstate 345 (Central Expressway) [Dallas] from Interstate 45 (Julius Schepps Freeway) to Bryan Street	Dallas	Dallas	0
01/25/84	I	Spur 366 (Woodall Rodgers Freeway) [Dallas] from US 75 to Interstate 35E	Dallas	Dallas	0

		reactar Register, vol. 60, 140. 627 Weathersday,	11pm 20;	201071101100	20000
		TABLE 105. – <u>Texas – Restricted H</u>	M routes		
Designation Date	Rou Ord	Route Description	City	County	Restriction(s) (0,1,2,3,4,5,6,7,8,9,i)
10/10/95	J	Loop 335 [Amarillo] from West Amarillo Blvd to City Limits (7 pm to 7 am)	Amarillo	Potter/ Randall	0
10/10/95	K	US 60/US 87/US 287 (Taylor and Filmore St. only) [Amarillo] from Interstate 40 to Loop 335	Amarillo	Potter/ Randall	0
		TABLE 106. – <u>Texas – Designated HRC</u>	Q/RAM rout	es	
Desig- nation Date	Route Order	Route Description	City	County	Designation(s) (A,B,I,P)
07/09/12	A	Big Spring, TX to Pecos, TX to Carlsbad, NM to WIPP North Access Road (Current New Mexico designated route)			P
07/09/12	В	Big Spring, TX to Andrews, TX to FM 115 to intersection with FM 128 in Texas to SR 128 in New Mexico to WIPP South Access Road			P
07/09/12	С	Big Spring, TX to Monahans, TX to Kermit, TX to Jal, NM to WIPP South Access Road			P
07/09/12	D	Big Spring, TX to Andrews, TX to Eunice, NM to Hobbs, NM to WIPP North Access Road			P
07/09/12	E	Big Spring, TX to Andrews, TX to Eunice, NM to Jal, NM to WIPP South Access Road			P

TABLE  $107. - \underline{Texas - Designated NRHM routes}$ 

Desig- nation Date	Route Order	Route Description	City	County	Designation(s) (A,B,I,P)
10/16/90	A1	Farm to Market 2061 [Edinburg] from Owassa Road to Farm to Market 1925 [Through only]	Edinburg	Hidalgo	A
10/16/90	A2	Farm to Market 1925 [Edinburg] from Bus. US 281 to Farm to Market 2061 [Through only]	Edinburg	Hidalgo	A
10/16/90	A2A	State 107 [Edinburg] from State 336 to Farm to Market 2061 [Through only]	Edinburg	Hidalgo	A
10/16/90	A3	Bus. US 281 [Edinburg] from its North intersection with US 281 to Farm to Market 1925 [Through only]	Edinburg	Hidalgo	A
10/16/90	A3A	Bus. US 281 [Edinburg] from Farm to Market 1925 to its South intersection with US 281 [Local destination only]	Edinburg	Hidalgo	A
10/16/90	<b>A</b> 4	US 281 [Edinburg] from its North intersection with Bus. US 281 to Owassa Road [Through only]	Edinburg	Hidalgo	A
10/16/90	<b>A</b> 4 <b>A</b> -1.0	Chapin Street [Edinburg] from Bus. US 281 to US 281 [Local destination only]	Edinburg	Hidalgo	A
10/16/90	<b>A</b> 4 <b>A</b> -2.0	Farm to Market 2128 [Edinburg] from Bus. US 281 to US 281 [Local destination only]	Edinburg	Hidalgo	A
10/16/90	<b>A4A-3</b> .0	McIntyre St. [Edinburg] from 12th Ave. to 10th Ave. [Local destination only.]	Edinburg	Hidalgo	A
10/16/90	A5A	Farm to Market 2128 [Edinburg] from Tower Road to US 281 [Through only]	Edinburg	Hidalgo	A
10/16/90	A5A-3.0	10th Ave. [Edinburg] from McIntyre to Cano Street [Local destination only]	Edinburg	Hidalgo	A
10/16/90	A5B	State 107 [Edinburg] from Tower Road to US 281 [Through only]	Edinburg	Hidalgo	A
10/16/90	A6A-3.0	Cano St. [Edinburg] from 10th Avc. to 12th Ave. [Local destination only.]	Edinburg	Hidalgo	A

TADLE 107	Tayac	Decignated	NRHM routes
TABLE 107.	– rexas –	Designated	INKIEWI TOULES

Desig- nation Date	Route Order	Route Description	City	County	Designation(s) (A,B,I,P)
10/16/90	A6A-3.0-A	State 107 [Edinburg] from 12th Ave. to US 281 [Local destination only]	Edinburg	Hidalgo	A
10/16/90	A7A-3.0	12th Ave. [Edinburg] from McIntyre to Cano Street [Local destination only]	Edinburg	Hidalgo	A
10/16/90	A8A-3.0-B	State 107 [Edinburg] from Farm to Market 2061 to 10th Ave. [Local destination only]	Edinburg	Hidalgo	A
04/15/81	B1	US 83 [Harlingen] from Southeast City Limits to West City Limits	Harlingen	Cameron	A
04/15/81	B2A	Spur 54 [Harlingen] from US 77 to US 83	Harlingen	Cameron	A
04/15/81	B3A-1.0	US 77 [Harlingen] from Northwest City Limits to Southeast City Limits	Harlingen	Cameron	A
04/15/81	B4A-1.0-A	Farm to Market 1479 (Rangerville Road) [Harlingen] from Southwest City Limits to US 77/83	Harlingen	Cameron	A
04/15/81	B4A-1.0-B	Loop 206 (Tyler St.) [Harlingen] from US 77 / US 83 to West City Limits	Harlingen	Cameron	A
04/15/81	B4A-1.0-C	Farm to Market 106 (Harrison St.) [Harlingen] from US 77 to West City Limits	Harlingen	Cameron	A
04/15/81	B4A-1.0-D	Bus. US 77 [Harlingen] from North City Limits to South City Limits	Harlingen	Cameron	A
04/15/81	B5A-1.0-D1	Loop 499 (Ed Carcy Dr.) [Harlingen] from Bus. US 77 N to US 77/83	Harlingen	Cameron	A
04/15/81	B5A-1.0-D2	Commerce St. [Harlingen] from Bus. US 77 N to Bus. US 77 S	Harlingen	Cameron	A
04/15/81	B5A-1.0-D3	Farm to Market 507 (Morgan Blvd.) [Harlingen] from Rio Hondo Rd. to Bus. US 77	Harlingen	Cameron	A
04/15/81	B5A-1.0-D3A	25th St. [Harlingen] from Rio Hondo Rd. to North City Limits	Harlingen	Cameron	A
04/15/81	B5A-1.0-D3B	Rio Hondo Rd. [Harlingen] from 25th Street	Harlingen	Cameron	A

	TABLE 107. – <u>Texas – Designated NRHM routes</u>				
Desig- nation Date	Route Order	Route Description	City	County	Designation(s) (A,B,I,P)
		to East City Limits			
04/15/81	B5A-1.0-D4	Farm to Market 106 (Harrison St.) [Harlingen] from East City Limits to Bus. US 77	Harlingen	Cameron	A
12/12/97	С	SH 255 (Camino Columbia Toll Road) [Laredo] from Interstate 35 to International Bridge III	Laredo	Webb	A
12/28/93	D1	Interstate 10 [El Paso] from East City Limits to North City Limits	El Paso	El Paso	A
12/28/93	D2A	Trowbridge Dr. [El Paso] from Interstate 10 to Delta Dr.	El Paso	El Paso	A
12/28/93	D2B	Airway Blvd [El Paso] from Interstate 10 to US 62/180	El Paso	El Paso	A
12/28/93	D3A	Delta Dr. [El Paso] from Trowbridge Dr. to Fonseca Dr.	El Paso	El Paso	A
12/28/93	D3B	US 62/180 (Montana Ave.) [El Paso] from East City Limits to Airway Blvd.	El Paso	El Paso	A
12/28/93	D4A	Fonesca Dr. [El Paso] from Delta Dr. to Loop 375	El Paso	El Paso	A
12/28/93	D4B	Loop 375 (Joe Battle Blvd.) [El Paso] from Interstate 10 to US 62/180	El Paso	El Paso	A
12/28/93	D5B	Loop 375 (Americas Ave.) [El Paso] from Border Highway (Loop 375) to Interstate 10	El Paso	El Paso	A
12/28/93	D5B-1.0	Farm to Market 659 [El Paso] from East City Limits to Loop 375 N (Americas Ave.) [Its North intersection with LP 375 (Americas Ave.)]	El Paso	El Paso	A
12/28/93	D6B	Loop 375 (Border Highway) [El Paso] from US 54 (Patriot Freeway) to Loop 375 (Americas Ave.)	El Paso	El Paso	A
12/28/93	D6B-2.0	Farm to Market 659 [El Paso] from LP 375	El Paso	El Paso	A

	TABLE 107. – <u>Texas – Designated NRHM routes</u>				
Desig- nation Date	Route Order	Route Description	City	County	Designation(s) (A,B,I,P)
		(Border Highway) to South City Limits [International boundary at Ysleta Port of entry Zaragoza Bridge]			
12/28/93	D7B	US 54 [El Paso] from New Mexico to South Loop 375	El Paso	El Paso	A
12/28/93	D7B-3.0	Interstate 110 [El Paso] from Cordova Port-of-Entry to Interstate 10	El Paso	El Paso	A
12/28/93	<b>D8B-4</b> .0	Fred Wilson Dr. [El Paso] from Airport Rd. to US 54	El Paso	El Paso	A
12/28/93	D9B-4.0-A	Railroad Dr. [El Paso] from Dyer St. (SP 478) to Fred Wilson Dr.	El Paso	El Paso	A
12/28/93	D9B-4.0-B	Marshall Rd. [El Paso] from Fred Wilson Dr. to Railroad Dr.	El Paso	El Paso	A
12/28/93	D10B-4.0-A	Spur 478 (Dyer Rd.) [El Paso] from Railroad Dr. to US 54 N	El Paso	El Paso	A
10/24/95	El	Interstate 20 [Odessa] from Southwest City Limits to Southeast City Limits	Odessa	Ector	A
10/24/95	E2A	Loop 338 [Odessa] from South City Limits to North City Limits	Odessa	Ector	A
06/14/83	F1	Interstate 20 [Midland] from East City Limits to West City Limits	Midland	Midland	A
06/14/83	F2A	Loop 250 [Midland] from Interstate 20 to Fairgrounds Rd.	Midland	Midland	A
06/14/83	F2B	Midkiff Rd. [Midland] from Interstate 20 to Loop 250	Midland	Midland	A
06/14/83	F2C	Cotton Flat Rd. [Midland] from Interstate 20 to Bus. I 20/ US 80	Midland	Midland	A
06/14/83	F2D	State 349 [Midland] from Interstate 20 to South City Limits	Midland	Midland/ Martin	A
06/14/83	F3A	Fairgrounds Rd. [Midland] from South City	Midland	Midland	A

	TABLE 107. – <u>Texas – Designated NRHM routes</u>					
Desig- nation Date	Route Order	Route Description	City	County	Designation(s) (A,B,I,P)	
		Limits to Loop 250				
06/14/83	F3A-1.0	Farm to Market 868 (Midland Dr.) [Midland] from Bus. SR 158 to Loop 250	Midland	Midland	A	
06/14/83	F3A-2.0	State 349 [Midland] from Loop 250 to North City Limits	Midland	Midland/ Martin	A	
06/14/83	F3C-1.0	Garfield St. [Midland] from Bus. SH 158 to Florida Ave.	Midland	Midland	A	
06/14/83	F3E-1.0	Scharbauer Rd. [Midland] from State 349 to Golf Course Rd.	Midland	Midland	A	
06/14/83	F4E-1.0	Golf Course Rd. [Midland] from Scharbauer Dr. to State 158	Midland	Midland	A	
10/01/91	G1	US 67 [San Angelo] from Southwest City Limits to Loop 306 W	San Angelo	Tom Green	A	
10/01/91	G2	Loop 306 [San Angelo] from US 67 N to US 87/US 277	San Angelo	Tom Green	A	
10/01/91	G3	US 87 [San Angelo] from loop 306 to South City Limits	San Angelo	Tom Green	A	
06/28/01	H1	Interstate 35 [Bexar County] from South IH 410 to Atascosa/Bexar county line	San Antonio	Bexar	A	
06/28/01	H2A	Interstate 410 [Bexar County] Entire Highway	San Antonio	Bexar	A	
06/28/01	H3A-1.0	US 90 [Bexar County] from West IH 410 to the Medina/Bexar county line	San Antonio	Bexar	A	
06/28/01	H3A-2.0	Interstate 10 [Bexar County] from North IH 410 to the Kendall/Bexar county line	San Antonio	Bexar	A	
06/28/01	H3A-3.0	US 281 [Bexar County] from North IH 410 to the Comal/Bexar county line	San Antonio	Bexar	A	
06/28/01	H3A-4.0	Interstate 35 [Bexar County] from North IH 410 to the Guadalupe/Bexar county line	San Antonio	Bexar	A	

Desig- nation Date	Route Order	Route Description	City	County	Designation(s) (A,B,I,P)
06/28/01	H3A-5.0	Interstate 10 [Bexar County] from East IH 410 to the Guadalupe/ Bexar county line	San Antonio	Bexar	A
06/28/01	H3A-6.0	US 87 [Bexar County] from East IH 410 to the Wilson/Bexar County line	San Antonio	Bexar	A
06/28/01	H3A-7.0	US 181 [Bexar County] from IH 410 to the Wilson/Bexar county line	San Antonio	Bexar	A
06/28/01	H3A-8.0	Interstate 37 [Bexar County] from IH 410 to Atascosa/Bexar county line	San Antonio	Bexar	A
06/28/01	H3A-9.0	US 281 [Bexar County] from South IH 410 to the Atascosa/ Bexar county line	San Antonio	Bexar	A
06/28/01	H3A-10.0	State 16 [Bexar County] from South IH 410 to the Atascosa/ Bexar county line	San Antonio	Bexar	A
01/08/93	<b>T</b> 1	Interstate 35 [New Braunfels] from North City Limits to South City Limits	New Braunfels	Comal	A
01/09/93	12A	Loop 337 [New Braunfels] from Interstate 35 N to Interstate 35 S	New Braunfels	Comal	A
10/07/82	J1	US 77 [Victoria] from West City Limits to North City Limits	Victoria	Victoria	A
10/07/82	J2A	Bus. US 59 [Victoria] from US 77 (downtown) to John Stockbauer Rd.	Victoria	Victoria	A
10/07/82	J2B	Loop 463 [Victoria] from US 87 to US 77	Victoria	Victoria	A
10/07/82	J3A	John Stockbauer Rd. [Victoria] from US 59 to Bus. US 59	Victoria	Victoria	A
10/07/82	J3A-1.0	State 185 [Victoria] from Bus. US 59 to South City Limits	Victoria	Victoria	A
10/07/82	J4A-2.0	US 59 [Victoria] from US 87 to East City Limits	Victoria	Victoria	A
10/07/82	J5A-2.0	US 87 [Victoria] from South City Limits to Northwest City Limits	Victoria	Victoria	A

 $T {\sf ABLE~107.} - \underline{Texas - Designated~NRHM~routes}$ 

Desig- nation Date	Route Order	Route Description	City	County	Designation(s) (A,B,I,P)
06/28/93	K1	Farm to Market 609 [La Grange] from West City Limits to Bus. US 71	La Grange	Fayette	A
06/28/93	K2	Bus. US 71 [La Grange] from West City Limits to Farm to Market 609	La Grange	Fayette	Α
06/28/93	L1	State 71 [La Grange] from East City Limits to West City Limits	La Grange	Fayette	A
06/28/93	L2	US 77 [La Grange] from North City Limits to State 71	La Grange	Fayette	A
08/06/90	M	US 59 [Rosenberg] from South City Limits to North City Limits	Rosenberg	Fort Bend	A
08/06/90	N	State 36 [Rosenberg] from 3400 Block to 4300 Block [This segment of State 36 is on the South side of town.]	Rosenberg	Fort Bend	A
08/06/90	O	State 36 [Rosenberg] from 500 Block [to US 90, 900 block only] to Farm to Market 529 [This segment of State 36 is to the Northwest side of town.]	Rosenberg	Fort Bend	A
01/21/87	P	US 90A [Stafford] from West City Limits to East City Limits	Stafford	Fort Bend	A
01/21/87	Q	US 59 [Stafford] from West City Limits to North City Limits	Stafford	Fort Bend/ Harris	A
03/25/91	R1	Farm to Market 518 [Pearland] from West City Limits to East City Limits	Pearland	Brazoria	A
03/25/91	R2A	State 35 [Pearland] from North City Limits to South City Limits	Pearland	Brazoria	A
03/04/70	S	Interstate 610 [Houston] Entire Highway	Houston	Harris	A
02/22/72	T	State 225 [Deer Park] from East City Limits to West City Limits	Deer Park	Harris	A
05/25/82	U1	State 6 [Santa Fe] from West City Limits to East City Limits	Santa Fc	Galveston	A

TABLE 107. – 7	Texas –	Designated	NRHM routes
----------------	---------	------------	-------------

TABLE 107. – <u>lexas – Designated NRHM routes</u>					
Desig- nation Date	Route Order	Route Description	City	County	Designation(s) (A,B,I,P)
05/25/82	U2A	Farm to Market 1764 [Santa Fe] Entire highway within city limits	Santa Fe	Galveston	A
05/25/82	U2B	Farm to Market 646 [Santa Fe] from North City Limits to South City Limits	Santa Fc	Galveston	Α
10/13/83	V1	Interstate 45 [Galveston, Galveston County] from West City Limits to Farm to Market 188 [Teichman Rd.]	Galveston	Galveston	A
		[See City of Galveston code for special restrictions/more information.]			
10/13/83	V2	State 275 (Port Industrial Blvd. and Harborside Drive) [Galveston, Galveston County] from Interstate 45 to 9th St.	Galveston	Galveston	A
		[See City of Galveston code for special restrictions/more information.]			
10/13/83	V3A	51st St./Seawolf Pkwy. [Galveston, Galveston County] from State 275 (Harborside Drive) to 1/4 mile south of Seawolf Park	Galveston	Galveston	A
		[See City of Galveston code for special restrictions/more information.]			
10/13/83	W1	State 342 (61st St.) [Galveston, Galveston County] from Broadway Ave. to Seawall Blvd.	Galveston	Galveston	A
		[See City of Galveston code for special restrictions/more information.]			
10/13/83	<b>W</b> 2	Broadway Ave. [Galveston, Galveston County (entire length)]	Galveston	Galveston	A
		[See City of Galveston code for special restrictions/more information.]			
03/01/72	X1	State 146 [Texas City, Galveston County] from North City Limits to South City Limits	Texas City	Galveston	A

 $T \text{ABLE } 107. - \underline{Texas - Designated NRHM routes}$ 

TABLE 107. 10. 10. 10. 10. 10. 10. 10. 10. 10. 10					
Desig- nation Date	Route Order	Route Description	City	County	Designation(s) (A,B,I,P)
03/01/72	X2A	Loop 197 [Texas City, Galveston County] from South City Limits to 2nd Ave. S.	Texas City	Galveston	A
03/01/72	X2B	Farm to Market 519 [Texas City, Galveston County] from State 146 to Loop 197	Texas City	Galveston	A
03/01/72	X2C	5th Ave. [Texas City, Galveston County] from State 146 to 14th St.	Texas City	Galveston	A
03/01/72	X2D	Farm to Market 1764 [Texas City, Galveston County] from Interstate 45 to State 146	Texas City	Galveston	A
03/01/72	X3A	2nd Ave. [Texas City, Galveston County] from Loop 197 to Bay St.	Texas City	Galveston	A
03/01/72	X3A-1.0	4th Ave. [Texas City, Galveston County] from Loop 197 to 10th St.	Texas City	Galveston	A
03/01/72	X3B-1.0	Grant Ave. [Texas City] from 5th Ave. South to FM 519/SH 341	Texas City	Galveston	A
03/01/72	X3C	14th St. [Texas City, Galveston County] from Loop 197 to 5th Ave. S.	Texas City	Galveston	A
03/01/72	X4A-1.0	10th St. [Texas City, Galveston County] from S. 4th Ave. to S. 6th Ave.	Texas City	Galveston	A
01/11/94	Y1	Interstate 45 [Dickinson] from Northwest City Limits to Southeast City Limits	Dickinson	Galveston	A
01/10/91	Y2	Interstate 45 [League City] from Northwest City Limits to Southeast City Limits	League City	Galveston	A
01/11/94	Y3A	Farm to Market 646 [Dickinson/League City] from Interstate 45 east to eastern City Limit [Dickinson].	Dickinson/ League City	Galveston	A
01/11/94	Y4A-1.0	Farm to Market 1266 [Dickinson] from Farm to Market 646 to Farm to Market 517	Dickinson	Galveston	A
05/21/92	Z1	Interstate 35 [Temple] from North City Limits to Southwest City Limits	Temple	Bell	A

		TABLE 107: ICAGS Designated 1	Tani Toutes		
Desig- nation Date	Route Order	Route Description	City	County	Designation(s) (A,B,I,P)
05/21/92	Z2A	Loop 363 [Temple] Entire Highway	Temple	Bell	A
07/07/81	AA1	State 36 [Brenham] from South City Limits to US 290	Brenham	Washington	A
07/07/81	AA2A	US 290 [Brenham] from East City Limits to West City Limits	Brenham	Washington	A
07/07/81	AB1	Farm to Market 577 [Brenham] from East City Limits to BS 36	Brenham	Washington	A
07/07/81	AB2	Bus. US 36 [Brenham] from North City Limits to Farm to Market 577	Brenham	Washington	A
07/07/81	AB2A	State 105 [Brenham] from Northeast City Limits to Farm to Market 577	Brenham	Washington	A
07/07/81	AB2B	Farm to Market 2935 [Brenham] from North City Limits to Farm to Market 577	Brenham	Washington	A
12/17/84	AC1	State 159 [Hempstead] from State 6 / Bus. US 290 to South City Limits	Hempstead	Waller	A
12/17/84	AC2A	Farm to Market 1887 [Hempstead] from State 159 to South City Limits	Hempstead	Waller	A
12/17/84	AC2B	State 6 / Bus US 290 [Hempstead] from North City Limits to East City Limits	Hempstead	Waller	A
12/17/84	AC3B-1.0	St. Mary's St. [Hempstead] from State 6 / Bus US 290 to Blasengane Rd.	Hempstead	Waller	A
12/17/84	AC3B-2.0	Farm to Market 1488 [Hempstead] from Bus. US 290/SH 6 to East City Limits	Hempstead	Waller	A
12/17/84	AC4B-1.0	Blasengane Rd. [Hempstead] from St. Mary's St. to US 290	Hempstead	Waller	A
09/28/87	AD1	State 146 [Mont Belvieu] from North City Limits to South City Limits	Mont Belvieu	Chambers	A
09/28/87	AD2A	Loop 207 [Mont Belvieu] from north SR 146 to South SR 146	Mont Belvieu	Chambers	A

TARLE 107	- Teyas -	Designated	NRHM	routes
TABLE IVI	– 16xas –	Designated	1 1 1 1 1 1 1 1 1 1	10000

	TABLE 107. – Texas – Designated INCHINI Toutes					
Desig- nation Date	Route Order	Route Description	City	County	Designation(s) (A,B,I,P)	
09/28/87	AD3A-1.0	Farm to Market 565 [Mont Belvieu] from Loop 207 to East City Limits	Mont Belvieu	Chambers	A	
09/23/82	AE1	Interstate 45 [Conroe] from North City Limits to South City Limits	Conroe	Montgomery	A	
09/23/82	AE2A	Loop 336 [Conroe] Entire highway within city limits	Conroe	Montgomery	A	
08/01/91	AF1	Interstate 10 [Beaumont] from East City Limits to West City Limits	Beaumont	Jefferson	A	
08/01/91	AF2A	US 69/96/287 [Beaumont] from North City Limits to Southeast City Limits	Beaumont	Jefferson	A	
08/01/91	AF2B	US 90 [Beaumont] from West City Limits to Interstate 10	Beaumont	Jefferson	A	
08/01/91	AF3A-1.0	Spur 380 (Railroad Ave.) [Beaumont] from US 69/ US96/US287 (Cardinal Dr.) to Washington Blvd	Beaumont	Jefferson	A	
08/01/91	AF3A-2.0	State 105 [Beaumont] from West City Limits to US 69/96/287	Beaumont	Jefferson	A	
08/01/91	AF4A-1.0	Washington Blvd. [Beaumont] from Spur 380 to Irving St.	Beaumont	Jefferson	A	
08/01/91	AF5A-1.0	Irving St. [Beaumont] from Washington Blvd. to Madison St.	Beaumont	Jefferson	A	
08/01/91	AF6A-1.0	Madison St. [Beaumont] from Irving St. to Grove St.	Beaumont	Jefferson	A	
01/16/78	AGI	Farm to Market 2110 [Crockett] from Southwest City Limits to Loop 304 SW	Crockett	Houston	A	
01/16/78	AG2	Loop 304 [Crockett] Entire highway	Crockett	Houston	A	
01/16/78	AG3A	State 7/21 [Crockett] from West City Limits to Loop 304 W	Crockett	Houston	A	
01/16/78	AG3B	Farm to Market 2076 [Crockett] from West City Limits to Loop 304 W	Crockett	Houston	A	

		Trible 107. Ichas Besignatea i	TGTT TOUTES		
Desig- nation Date	Route Order	Route Description	City	County	Designation(s) (A,B,I,P)
01/16/78	AG3C	Farm to Market 229 [Crockett] from Northwest City Limits to Loop 304 NW	Crockett	Houston	A
01/16/78	AG3D	US 287/State 19 [Crockett] from North City Limits to Loop 304 N	Crockett	Houston	A
01/16/78	AG3E	Farm to Market 2022 [Crockett] from Northeast City Limits to NE Loop 304	Crockett	Houston	A
01/16/78	AG3F	State 21 [Crockett] from Northeast City Limits to Loop 304 NE	Crockett	Houston	A
01/16/78	AG3G	State 7 [Crockett] from East City Limits to Loop 304 E	Crockett	Houston	A
01/16/78	AG3H	US 287 [Crockett] from Southeast City Limits to Loop 304 E	Crockett	Houston	A
01/16/78	AG3I	Farm to Market 2712 [Crockett] from South City Limits to Loop 304 S	Crockett	Houston	A
01/16/78	AG3J	State 19 [Crockett] from South City Limits to Loop 304 S	Crockett	Houston	A
08/16/88	AH1	US 59 [Lufkin] from South City Limits to South Loop 287	Lufkin	Angelina	A
09/23/88	AH2	Loop 287 [Lufkin] Entire highway	Lufkin	Angelina	A
08/16/88	AH3A	State 94 [Lufkin] from West City Limits to West Loop 287	Lufkin	Angelina	A
08/16/88	АН3В	State 103 [Lufkin] from West City Limits to West Loop 287	Lufkin	Angelina	A
08/16/88	AH3C	US 69 [Lufkin] from Northwest City Limits to Northwest Loop 287	Lufkin	Angelina	A
08/16/88	AH3D	US 59 [Lufkin] from North City Limits to North Loop 287	Lufkin	Angelina	A
09/23/88	АН3Е	State 103 [Lufkin] from East City Limits to East Loop 287 US 59/69	Lufkin	Angelina	A

 $TABLE\ 107. - \underline{Texas-Designated\ NRHM\ routes}$ 

	TABLE 107. – Texas – Designated Text In Toutes					
Desig- nation Date	Route Order	Route Description	City	County	Designation(s) (A,B,I,P)	
09/23/88	AH3F	US 69 [Lufkin] from Southeast City Limits to East Loop 287	Lufkin	Angelina	A	
09/20/77	AI1	US 59 [Nacogdoches] from South City Limits to Loop 224 S	Nacogdoches	Nacogdoches	A	
09/20/77	AI2	Loop 224 [Nacogdoches] Entire Highway	Nacogdoches	Nacogdoches	A	
09/20/77	AI3A	State 7 [Nacogdoches] from West City Limits to Loop 224 W	Nacogdoches	Nacogdoches	A	
09/20/77	AI3B	State 21 [Nacogdoches] from West City Limits to Loop 224 W	Nacogdoches	Nacogdoches	A	
09/20/77	AI3C	US 59 [Nacogdoches] from North City Limits to Loop 224 N	Nacogdoches	Nacogdoches	A	
09/20/77	AI3D	State 7 [Nacogdoches] from East City Limits to Loop 224 E	Nacogdoches	Nacogdoches	A	
09/20/77	AI3E	State 21 [Nacogdoches] from East City Limits to Loop 224 E	Nacogdoches	Nacogdoches	A	
08/22/88	AJ1	US 96 [Center] from North City Limits to South City Limits	Center	Shelby	A	
08/22/88	AJ2A	State 7 [Center] from West City Limits to US 96	Center	Shelby	A	
08/22/88	AJ2B	State 87 [Center] from West City Limits to US 96	Center	Shelby	A	
08/22/88	AK1	Loop 500 [Center] from US 96 S to East State 7	Center	Shelby	A	
08/22/88	AK2A	State 87 [Center] from East City Limits to Loop 500	Center	Shelby	A	
11/01/94	AL1	US 377 [Benbrook] from North City Limits to South City Limits	Benbrook	Tarrant	A	
03/06/79	AL2	US 377 [Fort Worth] from Southwest City Limits to Interstate 20	Fort Worth	Tarrant	A	

TADLE 107	Tevac	Decignated	NRHM routes
TABLE 107.	– rexas –	Designated	INKIDINI TOULES

Desig- nation Date	Route Order	Route Description	City	County	Designation(s) (A,B,I,P)
11/01/94	AL2A	Farm to Market 2871 [Benbrook] from West City Limits to US 377	Benbrook	Tarrant	A
09/06/84	AL3A-1.0	Interstate 20/820 [Benbrook] from East City Limits to West City Limits	Benbrook	Tarrant	A
03/06/79	<b>AL4A-</b> 1.0	Interstate 820 [Fort Worth] Entire highway [To include: Benbrook, Haltom, Hurst, Lake Worth, N. Richland Hills, Signaw]	Fort Worth	Tarrant	A
07/01/86	<b>AL4A-</b> 1.0	Interstate 820 [Haltom] from West City Limits to East City Limits	Haltom	Tarrant	A
09/09/86	<b>AL4A-1</b> .0	Interstate 820 [Hurst] from West City Limits to Southwest City Limits	Hurst	Tarrant	A
10/14/86	<b>AL4A-1</b> .0	Interstate 820 [Lake Worth] from South City Limits to East City Limits	Lake Worth	Tarrant	A
08/25/86	AL4A-1.0	Interstate 820 [North Richland Hills] from West City Limits to East City Limits	North Richland Hills	Tarrant	A
11/15/86	<b>AL4A-1</b> .0	Interstate 820 [Saginaw] from West City Limits to East City Limits	Saginaw	Tarrant	A
03/06/79	AL5A-1.0-A	Interstate 30 [Fort Worth] from West City Limits to West Interstate 820	Fort Worth	Tarrant	A
03/06/79	AL5A-1.0-B	State 199 (Jacksboro Hwy) [Fort Worth/Lake Worth] from Northwest City Limits of Fort Worth to Interstate 820 NW	Fort Worth/ Lake Worth	Tarrant	A
03/06/79	AL5A-1.0-C	Interstate 35 W [Fort Worth] from North City Limits to North Interstate 820	Fort Worth	Tarrant	A
08/25/86	AL5A-1.0-D	State 26 [North Richland Hills (entire highway within city limits)]	North Richland Hills	Tarrant	A
03/06/79	AL5A-1.0-E	Interstate 30 [Fort Worth] from East City Limits to East Interstate 820	Fort Worth	Tarrant	A
03/06/79	AL5A-1.0-F	State 180 [Fort Worth] from Interstate 820	Fort Worth	Tarrant	A

01/25/84 AN4A-2.0

TABLE 107. – <u>Texas – Designated NRHM routes</u>						
Desig- nation Date	Route Order	Route Description	City	County	Designation(s) (A,B,I,P)	
		to East City Limits				
09/02/86	AL5A-1.0-G	Interstate 20 [Forest Hill] from East City Limits to West City Limits	Forest Hill	Tarrant	A	
09/02/86	AL5A-1.0-H	Interstate 20 [Arlington] from East City Limits to West City Limits	Arlington	Tarrant	A	
03/06/79	AL6A-1.0-H	Interstate 20 [Fort Worth] from East City Limits to West City Limits	Fort Worth	Tarrant	A	
03/06/79	AL7A-1.0-H1	Interstate 35 W [Fort Worth] from South City Limits to Interstate 20	Fort Worth	Tarrant	A	
04/22/91	AM	US 287 [Mansfield] Entire Highway	Mansfield	Tarrant/ Johnson	A	
01/01/76	AN1	Interstate 35E [Lancaster] from North City Limits to South City Limits	Lancaster	Dallas	A	
01/25/84	AN2	Interstate 35 E [Dallas] from South City Limits to Interstate 20	Dallas	Dallas	A	
11/14/94	AN3A	Interstate 20 [Balch Springs] from East City Limits to South City Limits	Balch Springs	Dallas	A	
01/25/84	AN3A	Interstate 20 [Dallas] Entire Length within City Limits	Dallas	Dallas	A	
08/18/86	AN3A	Interstate 20 [Duncanville] from East City Limits to West City Limits	Duncanville	Dallas	A	
02/09/87	AN3A	Interstate 20 [Hutchins] from West City Limits to East City Limits	Hutchins	Dallas	A	
01/01/76	AN3A	Interstate 20 [Lancaster] from West City Limits to East City Limits	Lancaster	Dallas	A	
01/25/84	AN4A-1.0	US 67 [Dallas] from Interstate 20 to South City Limits	Dallas	Dallas	A	

Dallas

A

Dallas

Spur 408 [Dallas] from Interstate 20 to

Loop 12

TABLE 107	T	Daniamatad	NIDIIM masshare
TABLE 107.	. – rexas –	Designated	NRHM routes

Desig- nation Date	Route Order	Route Description	City	County	Designation(s) (A,B,I,P)
01/25/84	AN4A-3.0	State 342 [Dallas] from Interstate 20 to South City Limits	Dallas	Dallas	A
01/25/84	AN4A-4.0	Interstate 45 [Dallas] from Southeast City Limits to Interstate 20	Dallas	Dallas	A
01/25/84	AN4A-5.0	US 175 [Dallas] from South City Limits to Interstate 20	Dallas	Dallas	A
08/18/86	AN5A-1.0	US 67 [Duncanville] from East City Limits to South City Limits	Duncanville	Dallas	A
01/25/84	AN5A-2.0	Loop 12 [Dallas] from Spur 408 to South City Limits of Irving	Dallas	Dallas	A
01/25/84	AN5A-2.0-A	Spur 303 [Dallas] from Spur 408 to West City Limits	Dallas	Dallas	A
02/09/87	AN5A-4.0	Interstate 45 [Hutchins] from North City Limits to South City Limits	Hutchins	Dallas	A
06/20/91	AN6A-2.0	Loop 12 [Irving] from North City Limits to South City Limits	Irving	Dallas	A
01/25/84	AN6A-2.0-B	State 180 [Dallas] from Loop 12 to West City Limits	Dallas	Dallas	A
01/25/84	AN6A-2.0-C	Interstate 30 [Dallas] from West City Limits to Loop 12	Dallas	Dallas	A
01/25/84	AN7A-2.0	Loop 12 [Dallas] from North City Limits of Irving to Interstate 35 E	Dallas	Dallas	A
01/25/84	AN8A-2.0	Interstate 35 E [Dallas] from North City Limits to LP 12	Dallas	Dallas	A
01/25/84	AN8A-2.0-D	Spur 348 (Northwest Highway) [Dallas] from Loop 12 to West City Limits	Dallas	Dallas	A
01/25/84	AN9A-2.0-E	Interstate 635 [Dallas] Entire highway within Dallas City Limits	Dallas	Dallas	A
11/01/94	AN10A-2.0-E	Interstate 635 [Garland] from Southwest City Limits to South City Limits	Garland	Dallas	A

 $T \text{ABLE } 107. - \underline{Texas - Designated NRHM routes}$ 

		TABLE 107. ICALS Designated 1	INTIVI TOUCES		
Desig- nation Date	Route Order	Route Description	City	County	Designation(s) (A,B,I,P)
01/25/84	AN10A-2.0-E1	State 289 (Preston Rd.) [Dallas] from Interstate 635 to North City Limits	Dallas	Dallas	A
01/25/84	AN10A-2.0-E2	US 75 [Dallas] from North City Limits to Interstate 635 N	Dallas	Dallas	A
08/06/90	AN11A-2.0-E	Interstate 635 [Mesquite] from North City Limits to South City Limits	Mesquite	Dallas	A
11/14/94	AN12A-2.0-E	Interstate 635 [Balch Springs] from North City Limits to Interstate 20	Balch Springs	Dallas	A
03/28/96	AO1	US 62/82 [Lubbock] from Southwest City Limits to Loop 289 SW	Lubbock	Lubbock	A
03/28/96	AO2	Loop 289 (Lubbock) from W. US 62/82, North, East, South, & West to South Interstate 27/87	Lubbock	Lubbock	A
03/28/96	AO3A	State 114 [Lubbock] from West City Limits to Loop 289 W	Lubbock	Lubbock	A
03/28/96	AO3B	US 84 [Lubbock] from Northwest City Limits to Loop 289 N	Lubbock	Lubbock	A
03/28/96	AO3C	US 62/82 /SH 114 [Lubbock] from Northeast City Limits to Loop 289 NE	Lubbock	Lubbock	A
03/28/96	AO3D	US 84 [Lubbock] from Southeast City Limits to Loop 289 S	Lubbock	Lubbock	A
03/28/96	AO3E	Interstate 27 [Lubbock] from North City Limits to South City Limits	Lubbock	Lubbock	A
09/09/86	AP1	Interstate 27/ US 87/ US 60 [Amarillo] from South City Limits to Interstate 40	Amarillo	Potter/ Randall	A
10/10/95	AP2	US 60/US 87/US 287 (Buchanan and Pierce St. only) [Amarillo] from Loop 335 to Interstate 40 [7 p.m. to 7 a.m.]	Amarillo	Potter/ Randall	A
09/09/86	AP2A	Interstate 40 [Amarillo] from East City Limits to West City Limits	Amarillo	Potter/ Randall	A

<b>TABLE 107</b>	- Texas -	Designated	NRHM routes
TADLE IVI	- I CAas -	Designated	TYINI IVI IOUIUS

Desig- nation Date	Route Order	Route Description	City	County	Designation(s) (A,B,I,P)
09/09/86	AP3A	Loop 335 [Amarillo] from Dumas Dr. [(US 87/US 287)] to West City Limits	Amarillo	Potter/ Randall	A
09/09/86	AP3A-1.0	Loop 335 [Amarillo] from NE 24th Ave. to Interstate 40	Amarillo	Potter/ Randall	A
09/09/86	AP3B	Loop 335 [Amarillo] from Dumas Dr. [US 27/US 287] to East City Limits	Amarillo	Potter/ Randall	A
09/09/86	AP4A-1.0-A	US 60 [Amarillo] from East City Limits to Loop 335 E	Amarillo	Potter/ Randall	A
09/09/86	AQ1	BI 40 [Amarillo] from West City Limits to Farm to Market 1719	Amarillo	Potter/ Randall	A
09/09/86	AQ2	Farm to Market 1719 [Amarillo] from North City Limits to BI 40	Amarillo	Potter/ Randall	A

#### TABLE 108. - State: Utah

**State Agency:** UT DOT FMCSA: UT FMCSA Field Office

POC: Lane Murphy POC: UT Motor Carrier Division Administrator

Motor Carrier Division 4501 310 East 4500 South, Suite 102 Address: Address:

South 2700 West Salt Lake City, UT 84107 Phone: (801) 288-0360 P.O. Box 148240

(801) 288-8867 Salt Lake City, UT 84114-8240 Fax:

(801) 965-4508 Phone: (801) 965-4211 Fax: Web Address: www.udot.utah.gov/

# TABLE 109. – <u>Utah – Designated HRCQ/RAM routes</u>

Desig- nation Date	Route Order	Route Description	Designation(s) (A,B,I,P)
07/01/97	A1	Interstate 80 from Interstate 84 to Wyoming	P
07/01/97	A2	Interstate 84 from Interstate 15 to Interstate 80 [Note: The Perry Port of Entry on I-15/I-84 is a designated safe haven for radioactive materials in transit.]	P
07/01/97	A3	Interstate 15 from Idaho to Interstate 84	P

#### TABLE 110. – Utah – Designated NRHM routes

Desig- nation Date	Route Order	Route Description	Designation(s) (A,B,I,P)
07/01/97	A	All Interstates [The Utah Department of Transportation states that all Interstate routes in the State are designated NRHM routes.]	A

## TABLE 111. – State: Vermont

FMCSA:	VT FMCSA Field Office
	FMCSA:

William E. Irwin, Sc.D., CHP POC: POC: VT Motor Carrier Division Administrator

108 Cherry St. 87 State St., Room 305 Address: Address:

Burlington, VT 05402 P.O. Box 338

Montpelier, VT 05601 Phone: (802) 863-7238

Fax: (802) 865-7745 Phone: (802) 828-4480

(802) 828-4581 Web Address: vem.vermont.gov/ Fax:

#### TABLE 111. – State: Vermont

### No designated or restricted routes as of 03/30/2015

#### TABLE 112. - State: Virginia

State Agency: VA DOT FMCSA: VA FMCSA Field Office

POC: VA Motor Carrier Division Administrator

Address: 1221 East Broad St. Address: 400 North 8th St., Suite 750

Richmond, VA 23219 Richmond, VA 23219

Web Address: virginiadot.org/

### TABLE 113. – Virginia – Restricted HM routes

Route Order	Route Description	Restriction(s) (0,1,2,3,4,5,6,7,8,9,i)
A	East River Mountain Tunnel - Interstate 77 [Phone: (276) 928-1994]	7
	Highway Route Controlled Quantities (HRCQ) of high level radioactive material is not allowed	
В	Big Walker Mountain Tunnel - Interstate 77 [Phone: (276) 228-5571]	7
	Highway Route Controlled Quantities (HRCQ) of high level radioactive material is not allowed	
C	Airport Tunnel (Airport Rd [State 118]) [City of Roanoke] from Trapper Cir NW to Dent Rd NW	0
	Order A	A East River Mountain Tunnel - Interstate 77 [Phone: (276) 928-1994]  Highway Route Controlled Quantities (HRCQ) of high level radioactive material is not allowed  B Big Walker Mountain Tunnel - Interstate 77 [Phone: (276) 228-5571]  Highway Route Controlled Quantities (HRCQ) of high level radioactive material is not allowed  C Airport Tunnel (Airport Rd [State 118]) [City of Roanoke] from Trapper Cir NW

#### TABLE 113. – Virginia – Restricted HM routes

Desig- nation Date	Route Order	Route Description	Restriction(s) (0,1,2,3,4,5,6,7,8,9,i)
11/15/95	D	Elizabeth River Tunnel [Downtown] - Interstate 264 [Phone: (757) 494-2424].	1,2,3,4,5,6,7,8,i
		Materials in hazard classes 1.1, 1.2, 1.3, 2.3, 4.3, 6.1, 7 (i.e., Highway Route	

Materials in hazard classes 1.1, 1.2, 1.3, 2.3, 4.3, 6.1, 7 (i.e., Highway Route Controlled Quantities-HRCQ), and toxic inhalation hazard are not allowed passage through this tunnel.

Materials in hazard classes 2.1, 3, 5.1, 5.2, and 8, are allowed access to this tunnel only in "non-bulk".

Hazmat shipper MUST abide by rules and regulations outlined in VDOT's "Rules and Regulations Governing the Transportation of Hazardous Materials through Bridge-Tunnel Facilities". For additional information, see <a href="https://www.virginiadot.org/info/resources/vdothazmat.pdf">www.virginiadot.org/info/resources/vdothazmat.pdf</a>

		TABLE 113. – Virginia – Restricted HM routes	
Desig- nation Date	Route Order	Route Description	Restriction(s) (0,1,2,3,4,5,6,7,8,9,i)
11/15/95	Е	Elizabeth River Tunnel [Midtown] - US 58 [Phone: (757) 683-8123]	1,2,3,4,5,6,7,8,i
		Materials in hazard classes 1.1, 1.2, 1.3, 2.3, 4.3, 6.1, 7 (Highway Route Controlled Quantities (HRCQ)), and toxic inhalation hazard are not allowed passage through this tunnel.	
		Materials in hazard classes 2.1, 3, 5.1, 5.2, and 8, are allowed access to this tunnel only in "non-bulk".	
		Hazmat shipper MUST abide by rules and regulations outlined in VA DOT's "Rules and Regulations Governing the Transportation of Hazardous Materials through Bridge-Tunnel Facilities". For additional information, see <a href="https://www.virginiadot.org/info/resources/vdothazmat.pdf">www.virginiadot.org/info/resources/vdothazmat.pdf</a>	
11/15/95	F	Monitor-Merrimac Memorial [Bridge/Tunnel] - Interstate 664 [Phone: (757) 247-2123]	1,2,3,4,5,6,7,8,i
		Materials in hazard classes 1.1, 1.2, 1.3, 2.3, 4.3, 6.1,7 (i.e., Highway Route Controlled Quantities-HRCQ), and toxic inhalation hazard are not allowed passage through this tunnel.	
		Materials in hazard classes 2.1, 3, 5.1, 5.2, and 8, are allowed access to this tunnel only in non-bulk".	
		Hazmat shipper MUST abide by rules and regulations outlined in VDOT's "Rules and Regulations Governing the Transportation of Hazardous Materials through Bridge-Tunnel Facilities". For additional information, see <a href="https://www.virginiadot.org/info/resources/vdothazmat.pdf">www.virginiadot.org/info/resources/vdothazmat.pdf</a>	

TABLE 113. – Virginia – Restricted HM routes					
Designation Date	Route Order	Route Description	Restriction(s) (0,1,2,3,4,5,6,7,8,9,i)		
11/15/95	G	Hampton Roads Bridge-Tunnel [Interstate 64] [Phone: (757) 727-4832]	1,2,3,4,5,6,7,8,i		
		Materials in hazard classes 1.1, 1.2, 1.3, 2.3, 4.3, 6.1, 7 (i.e., Highway Route Controlled Quantities-HRCQ), and toxic inhalation hazard are not allowed passage through this tunnel.			
		Materials in hazard classes 2.1, 3, 5.1, 5.2, and 8, are allowed access to this tunnel only in "non-bulk".			
		Hazmat shipper MUST abide by rules and regulations outlined in VDOT's "Rules and Regulations Governing the Transportation of Hazardous Materials through Bridge-Tunnel Facilities". For additional information, see <a href="https://www.virginiadot.org/info/resources/vdothazmat.pdf">www.virginiadot.org/info/resources/vdothazmat.pdf</a>			
11/12/96	Н	Chesapeake Bay Bridge - Tunnel [Phone: (757) 331-2960]	1,2,3,4,5,6,7,8,9,i		
		The jurisdiction for this bridge and tunnel falls under the Chesapeake Bay Bridge and Tunnel District, which maintains its own regulations on hazardous materials.]			
		Classes 1.1, 1.2, 1.3, 2.3, 4.3, and 6.1 (Inhalation Hazard only) are not allowed passage in any quantity.			
		Classes 2.1., 2.2, 3, 4.1, 4.2, 5.1, 5.2, 6.1, 7, 8, and 9 are prohibited in limited circumstances.			
		For additional information on route restrictions, see <a href="https://www.cbbt.com/hazmat.html">www.cbbt.com/hazmat.html</a>			

Phone:

		TABLE 114. – <u>Virginia – Designated NRHM routes</u>	
Designation Date	Route Order	Route Description	Designation(s) (A,B,I,P)
07/31/95	A	Interstate 495 [** Restricted to right lanes only **]	A

# TABLE 115. – State: Virginia

State Agency: Dept. of Emergency Mgmt. FMCSA: VA FMCSA Field Office

POC: Brian Iverson POC: VA Motor Carrier Division Administrator

Address: 10501 Trade Court Address: 400 North 8th St., Suite 750

Richmond, VA 23236 Richmond, VA 23219

(804) 897-9953 **Phone:** (804) 771-8585

Fax: (804) 897-6576 Fax: (804) 771-8670 Web Address: www.vaemergency.gov/

# TABLE 116. – Virginia – HRCQ/RAM routes

Desig- nation Date	Route Order	Route Description	Designation(s) (A,B,I,P)
03/11/94	A	US 460 from West Virginia to State 100 [Pearisburg]	P
03/11/94	<b>B</b> 1	US 220 Alt. from US 460 to Interstate 81	P
03/11/94	B2	US 460 from State 726 [Mt. Athos Rd. in Lynchburg] to US 220 Alt.	P
03/11/94	В3	State 460 from Interstate 85 to State 726 [Mt. Athos Rd. in Lynchburg]	P
03/11/94	B4	Interstate 85 from Interstate 95 to State 460	P
03/11/94	<b>C</b> 1	US 58 from Portsmouth to Interstate 95	P
03/11/94	C2A	US 460 from US 1 [in Petersburg] to US 58 [North of Suffolk]	P
03/11/94	C2B	State 10 from State 156 to State 58	P
03/11/94	C3B	State 156 from State 5 to State 10	P
03/11/94	C3B-1.0	US 17/US 258 from Interstate 64 to State 10	P
03/11/94	C4B	State 5 from State 155 [in Charles City] to State 156	P

TABLE 116. – <u>Virginia – HRCQ/RAM routes</u>				
Desig- nation Date	Route Order	Route Description	Designation(s) (A,B,I,P)	
03/11/94	C5B	State 155 from Interstate 64 to State 5 [at Charles City]	P	
03/11/94	D	US 29 from Interstate 66 to Interstate 64	P	
03/11/94	El	US 522 from State 208 to Interstate 64	P	
03/11/94	E2	State 208 from US 522 to US 1	P	
03/11/94	E3	US 1 from State 208 to Interstate 95 [At Four Mile Fork]	P	

# TABLE 117. - State: Washington

State Agency:	WA DOT Commercial Vehicle Services	FMCSA:	WA FMCSA Field Office
Brate rigency.	Wil Bot Commercial Venicle Services	TIVICOIT.	WITT INICIAL TICIA OTTICA

POC: Ann Ford, Commercial Vehicle Services POC: WA Motor Carrier Division Administrator

Administrator Address: 2424 Heritage Court, SW, Suite 302

 Address:
 PO Box 47367
 Olympia, WA 98502

 Olympia, WA 98504-7367
 Phone:
 (360) 753-9875

Phone: (360) 705-7341 Fax: (360) 753-9024
Fax: (360) 704-6350

Web Address: wsdot.wa.gov/CommercialVehicle/

### TABLE 118. – Washington – Restricted HM routes

Desig- nation Date	Route Order	Route Description	City	County	Restriction(s) (0,1,2,3,4,5,6,7,8,9,i)
1990	A	I-90 [Seattle] MP 3 - 6 Flammable loads cannot be transported through the Mercer Island tunnel or the tunnel on the west side of Lake Washington when the sprinkler systems are not operational or being tested	Seattle	King	3
1989	В	I-5 [Scattle] MP 164 Flammable loads cannot be transported through the tunnel under convention center when the sprinkler systems are not operational or being tested"	Scattle	King	3

Address:

#### TABLE 119. - State: West Virginia

State Agency: WV DOT, District 6 FMCSA: WV FMCSA Field Office

POC: David Sada POC: WV Motor Carrier Division Administrator

1 DOT Drive Address: 700 Washington St. East Moundsville, WV Geary Plaza, Suite 205

26041-1605 Gearly Flaza, Stiffe 203 Charleston, WV 25301

 Phone:
 (304) 843-4032
 Phone:
 (304) 347-5935

 Fax:
 (304) 843-4059
 Fax:
 (304) 347-5617

Web Address: www.transportation.wv.gov/Pages/default.aspx

#### TABLE 120. – West Virginia – Restricted HM routes

Desig- nation Date	Route Order		Route Description	Restriction(s) (0,1,2,3,4,5,6,7,8,9,i)
12/06/66	A	Wheeling Tunnel (at I-70)		1,3,4

#### TABLE 121. - State: Wisconsin

State Agency: WI DOT FMCSA: WI FMCSA Field Office

POC: WI Motor Carrier Division Administrator

Address: Office of the Secretary Address: 1 Point Place, Suite 101

P.O. Box 7910 Madison, WI 53719

Madison, WI 53707 **Phone:** (608) 662-2010 **Phone:** (608) 266-1114 **Fax:** (608) 829-7540

Phone: (608) 266-1114 Fax: (608) 829-7540 Fax: (608) 266-9912

Web Address: www.dot.state.wi.us

No designated or restricted routes as of 03/30/2015

#### TABLE 122. – State: Wyoming

State Agency: WY Highway Patrol FMCSA: WY FMCSA Field Office

POC: Capt. Scot Montgomery POC: WY Motor Carrier Division Administrator

Address: 5300 Bishop Blvd Address: 1637 Stillwater Avenue, Suite F

Cheyenne, WY 82009 Cheyenne, WY 82009

Phone: (307) 777-4312 Phone: (307) 772-2305

Fax: (307) 777-4282 Fax: (307) 772-2905

Web Address: www.whp.dot. state.wy.us/wydot

TABLE 123. – Wyoming – Restricted HM routes					
Desig- nation Date	Route Order	Route Description	City	County	Restriction(s) (0,1,2,3,4,5,6,7,8,9,i)
04/12/94	A	City of Cheyenne [City Ordinance: Hazardous materials and radioactive materials may not be transported by motor vehicle within the City of Cheyenne except for the purpose of making pickups and/or deliveries within the City, unless such routing is consistent with 49 CFR 397.7 or 49 CFR 177.825.	Cheyenne	Laramie	0
		Motor vehicles carrying hazardous and/or radioactive materials which are making local pickups and/or deliveries must be operated over the safest and most direct route to and from the origination and destination point. Such routes shall not pass through residential areas unless there is no practical alternative.]			

# **End of National Hazardous Materials Route Registry**

[FR Doc. 2015–09701 Filed 4–28–15; 8:45 am]

BILLING CODE 4910-EX-C